# Inland Fisheries Service Report

Recreational Fisheries Report



Fisheries Performance Assessment
Technical Report
Woods Lake - October 2018





# Fisheries Performance Assessment Technical Report – Woods Lake Oct 2018

### I. Contents

I. INTRODUCTION	I
2. FPA SURVEY METHODOLOGY	2
2.1. In-Lake Population Survey	2
2.2. Annual Postal Survey	2
2.3. Analysis methods	2
3. RESULTS	3
3.1. In-Lake Population Survey 2018	3
3.2. Angler Postal Survey	5
4. DISCUSSION	7
5. RECOMMENDATIONS	8
6. APPENDIX	9

### Fisheries Performance Assessment Technical Report – Woods Lake Oct 2018

#### I. Introduction

Woods Lake was originally a natural lake that was enlarged in 1911 with the construction of a levee across the upper Lake River. This remained until the establishment of the Arthurs Lake dam in 1962 that resulted in cessation of natural flows into Woods Lake. Consequently, to meet downstream irrigation requirements, a seven metre high rock fill dam was constructed, substantially increasing the size of Woods Lake to around 1 250 Ha.

The lake is an important brown trout fishery with around  $4\,000 - 5\,000$  anglers fishing this water per season. It is presently the second most popular freshwater fishery in the State.

Brown trout naturally recruit from the upper Lake River in the section of stream between Woods Lake and the dam at Arthurs Lake. The lake has never been stocked with brown trout. Evidence from this survey and bycatch collected during the annual monitoring for galaxids, suggests consistent annual recruitment maintains a healthy and robust fishery.

The fishery has until 2006, been accessed primarily by a high clearance 4WD track. During 2006-07, this track was upgraded to an all vehicle standard. Fishing effort has since increased substantially and is on average three times the long term average pre 2006.

The Woods Lake fishery is regulated with a minimum fish size limit of 300 mm and a daily bag limit of 5 fish, consisting of only 2 fish over 500 mm. The fishing season opens on the first Saturday in August and closes the Sunday nearest the 30 April in the next year, with the lake open to all methods of fishing.

Fisheries Performance Assessment Technical Report – Woods Lake Oct 2018

### 2. FPA Survey Methodology

#### 2.1. In-Lake Population Survey

During 3-5 October 2018, 80 box traps were set each night for two nights (total of 160 box trap sets) with all habitats around the shoreline surveyed (see appendix A). All fish were identified as female, male or indeterminate/immature and weighed to the nearest 10 grams and measured to the nearest mm (fork length). Captured fish were not marked but were released away from the trap site after being processed. At the time of the survey the lake level was 0.4 metres (737.37msl) from full supply (see appendix B). Weather details during the survey are presented in appendix C.

#### 2.2. Annual Postal Survey

Since 1986, the Service has conducted a postal survey seeking information about anglers' catches. The survey comprises a form sent to ten percent of all categories of anglers, asking set questions about their angling (catch of trout) for the past season. This information is entered into a database and information on catch per day, harvest and angling effort is extrapolated. This provides a long term overview of individual fishery performance in addition to characterising effort. In this report, only records post 2000 are analysed.

#### 2.3. Analysis methods

Condition factor for all fish was calculated using the basic formula of K=10<sup>5</sup> x weight/length<sup>3</sup>. This provides a basic generalised result that can be used to compare other fish and fisheries. Condition factor categories assigned to each level of condition i.e. poor, fair, good or excellent, are reflective of an individual fish or population at a particular time within the reproductive cycle and will therefore change during this cycle e.g. high during peak spawning condition. *NB* Categories are indicative and may not necessarily reflect the perception of anglers in general. Growth equation was generated by fitting a standard linear equation to the ln for weight against ln length data.

### Fisheries Performance Assessment Technical Report – Woods Lake Oct 2018

### 3. Results

#### 3.1. In-Lake Population Survey 2018

During 3 - 5 October 2018, an in-lake survey was conducted at Woods Lake to examine:

- Catch Per Unit Effort (CPUE) for brown trout,
- population structure and,
- the condition of fish.

#### **CPUE**

In total, 368 brown trout were captured from 160 box trap sets. This equates to a CPUE of 2.30 fish per trap. Woods Lake has never been surveyed for trout previously, consequently there are no results to compare this data with.

#### Weight and Length Information

The total catch consisted of 39% females, 34% males with the remaining 27% being immature or indeterminate fish. Table I shows the summary statistics for these fish separated by sex. On average, male fish were significantly heavier than female fish by around 204 grams.

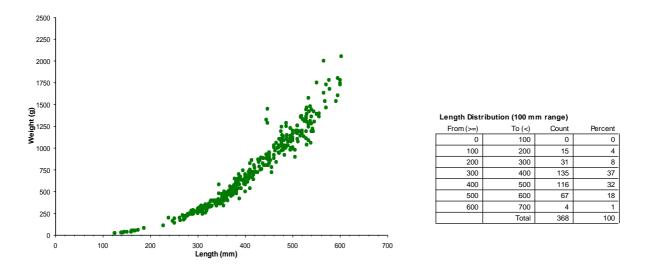
The average weight for all fish, including immature/indeterminate fish was 724 grams. The average weight for fish over 300 mm was 804 grams, with 88% of the catch being greater than 300 mm length. The average weight of fish over 500 mm was 1.34 kg, with 19% of the catch being greater than 500 mm (see figures 1& 2).

Grouping	Measurement	Mean	Std Error	Minimum	Maximum		
All brown trout	Length (mm)	403	5.19	125	603		
	Weight (g)	724	22.25	20	2 050		
(n=368)	Cond Factor (k)	0.98	0.01	0.68	1.62		
	Length (mm)	466	6.09	316	603		
Male	Weight (g)	1006	32.96	350	2 050		
(n=124)							
	Cond Factor (k)	0.96	0.01	0.72	1.62		
	Length (mm)	430	5.82	283	600		
Female	Weight (g)	802	29.20	250	2 000		
(n=142)							
	Cond Factor (k)	0.97	0.01	0.68	1.43		
Immature/	Length (mm)	288	6.52	125	389		
indeterminate	Weight (g)	273	13.15	20	640		
(n=102)	Cond Factor (k)	1.03	0.01	0.77	1.48		

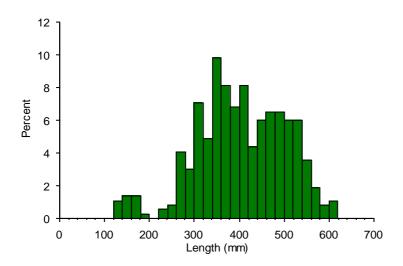
**Table 1:** Length, weight and condition factor for brown trout separated by sex or immature fish.

### Fisheries Performance Assessment Technical Report – Woods Lake Oct 2018

The growth of fish appears to be good with all fish showing a consistent increase in length overtime (see figure 1). The linear growth equation parameter of 2.8 is similar to other fisheries eg. Little Pine Lagoon. Moreover, 19 percent of fish had grown to over 500 mm, with these fish not displaying any signs of being underweight. There was however, a significant proportion of fish that recoded a lower condition factor i.e. below 1.0 k-factor (see figure 3).



**Figure 1:** Length/weight regression for brown trout captured 2018 (Linear growth equation  $Y = -10.363 + 2.803 * X: R^2 = 0.982$ )



**Figure 2:** Length frequency for brown trout 2018.

There was strong evidence that recruitment of brown trout has been solid across several years with multiple length classes present (see figure 2). Of particular interest is the very large grouping of fish in the 260-420 mm length range and the signature of I<sup>+</sup> year old fish in the 120-200 mm range. In addition to this information, a survey of the galaxiid population during 28-29 November 2018, showed the presence of a strong cohort of young of the year brown trout fry (30-50 mm length), indicating a further strong recruitment year in 2018.

### Fisheries Performance Assessment Technical Report – Woods Lake Oct 2018

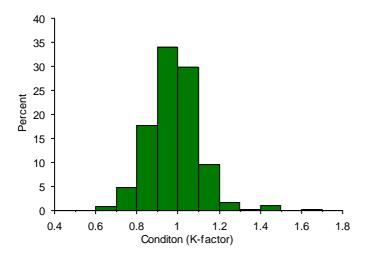


Figure 3: Condition factor for brown trout 2018.

In general, the overall condition of brown trout was below expectation, with an average k-factor of 0.98 for all fish captured (see figure 3). There was no suggestion that larger fish were in any poorer condition than smaller fish. This appears to be a function of fish being slow to put on weight early in the season rather than any wider systemic environmental issue.

#### 3.2. Angler Postal Survey

Average (mean) fishing effort in the period 2000-18 was 8 777 angler days per season, with a low of 1 033 days in 2000-01 and a high of 18 994 days during 2017-18 (see figure 4). Overall, the increase in angling effort post 2005-06 is related to the upgrading of the access track to an all vehicle standard. The increase in fishing effort during 2008–10 is likely a consequence of drought conditions during 2006–08 affecting other major fisheries. During this time, a large influx of anglers elected to fish Woods Lake and Little Pine Lagoon. The drought broke in 2009 and anglers have continued to fish at Woods Lake that has provided favourable fishing conditions. A significant increase in angling effort was recorded for the 2017-18 season at a high of 18 994 days and resulted in a record high estimated harvest of 52 088 brown trout (see figure 6). This high harvest was essentially driven by increased fishing effort assisted by a continued improvement in water quality.

The average daily catch rate was 2.6 brown trout with the daily catch rate never falling below 1.7 fish (see figure 7). The highest daily catch rate of 4.1 fish was recorded for the 2005-06 season and is related to the initial upgrading of the access road and the take up of latent fishing effort.

The average number of days fished by anglers within each season has fluctuated over time around the long term average of 3.8 days and had little effect on angling effort (see figure 5).

# Fisheries Performance Assessment Technical Report – Woods Lake Oct 2018

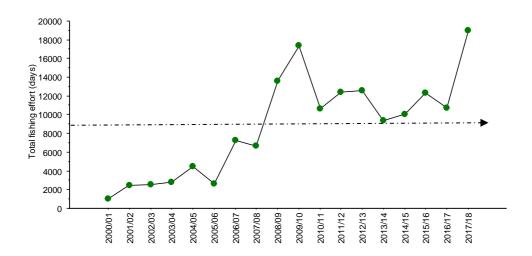


Figure 4: Total fishing effort 2000 – 18 (dotted line indicates long-term average).

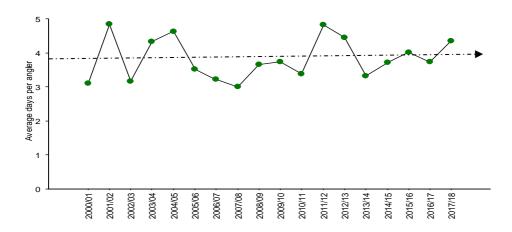


Figure 5: Number of days fished per angler for each season 2000 – 18 (dotted line indicates long-term average).

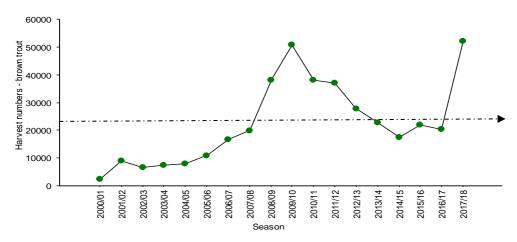


Figure 6: Estimated harvest of brown trout 2000 – 18 (dotted line indicates long-term average).

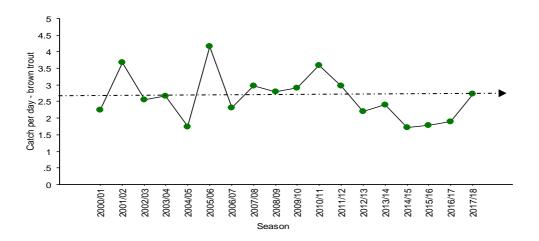


Figure 7: Daily catch rate for brown trout 2000 – 18 (dotted line indicates long-term average).

#### 4. Discussion

The Woods Lake trout fishery appears to be robust and performing well. Based on CPUE, the lake supports a moderately high abundance of brown trout across a range of length classes. At present, there is a high proportion of fish (51%) in the 260-420 mm length range that are dominate in the fishery. Consequently, the average weight for all fish surveyed was 724 grams. Nonetheless, there still remains a significant proportion (19%) of fish over 500 mm length (average 1.34 kg). The average weight for fish over the legal size limit of 300 mm was 804 grams, with 88% of the catch being greater than 300 mm length. Additionally, indications are that recruitment from the 2017 and 2018 spawning is substantial and likely to continue the dominance of smaller fish in the lake.

The condition of brown trout was on average lower than expected and was apparent across all fish lengths. This appears to be a function of fish being slow to put on weight early in the season rather than any wider systemic environmental or ecological issue, as no fish showed any signs of being abnormally underweight. It is likely there is significant competition occurring within the trout population that is limiting early season weight gain but at present, this is not a major concern as the annual harvest is correspondingly high and limiting the population size.

In relation to catch and the harvest figures, there is a significant increase across most results, which correlates with the upgrading of the access road during 2006-07. For the period 2000-06, fishing effort was around 2 600 days, while for 2007-18 this increased to around 11 500 days (342%). Consequently, the annual harvest of brown trout tripled to around 30 000 brown trout. Despite these increases, the daily catch rate has typically fluctuated around the long term average of 2.6 fish during 2000-18. These figures suggest that prior to 2006-07, there was significant latent effort in the fishery. This effort is now being fully exploited and careful management of the trout fishery is required to maintain acceptable angler expectation levels.

### Fisheries Performance Assessment Technical Report – Woods Lake Oct 2018

Current bag and size limits are expected to assist in sustaining the fishery but ideally, in the long term, a reduction in overall angling effort is desirable. This is especially relevant to periods when recruitment of brown trout is lower than presently occurring.

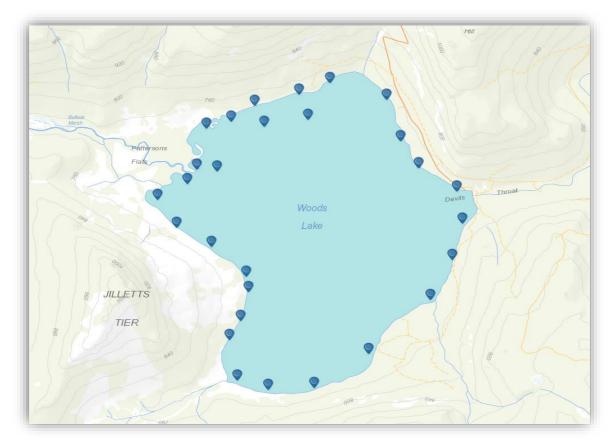
In summary, the Woods Lake fishery has a moderately high abundance of brown trout across a wide range of sizes. The condition of brown trout was on average lower than expected across all fish lengths, nonetheless the growth of fish over time was good and similar to comparable fisheries. The annual harvest relative to fish abundance is substantial and reliant on consistent annual recruitment to maintain the fishery at acceptable levels. Current bag and size limit regulations are in part assisting in maintaining the sustainability of the fishery, however a reduction in total fishing effort over time is desirable.

#### 5. Recommendations

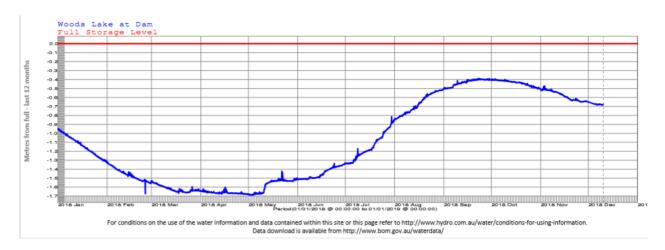
- The trout fishery at Woods Lake continues to be managed by way of adjustment to bag and size limits. At present, the minimum size limit of 300 mm with a daily bag limit of 5 fish consisting of only 2 fish over 500 mm length is sufficient. However, it will be necessary to monitor ongoing fishing effort and annual harvest.
- Monitoring of future angling effort and harvest will be achieved by angler feedback and assessment via the annual postal survey.
- To assist with on-going fishery management, it may be advantageous to establish an index of annual recruitment for Woods Lake.
- Monitoring of the brown trout population is in accordance with the schedule as outlined in the Tasmanian Inland Recreational Fishery Management Plan 2018-28 (two surveys over life of the plan).
- There are no performance targets set for Woods Lake but maintenance of long term daily catch rates are desirable.
- To reduce fishing effort, other waters should be promoted as alternate fisheries e.g. Little Pine Lagoon, Great Lake and Arthurs Lake
- The results of this survey suggest sampling effort and the timing of the survey are appropriate.

Fisheries Performance Assessment Technical Report – Woods Lake Oct 2018

### 6. Appendix



**Appendix A:** Box trap string sets Woods Lake survey, October 2018 (80 box traps).



Appendix B: Lake level plot overtime Woods Lake (Hydro Tasmania www.hydro.com.au/water/lake-levels).

# Fisheries Performance Assessment Technical Report – Woods Lake Oct 2018

#### Liawenee, Tasmania October 2018 Daily Weather Observations

Date Day   Min Max   C			Ten	nps	D-:	F	C	Max	wind	gust	9 am						3 pm						
1 Mo 42 15.1 0 W 52 13.05 12.7 28 W 22 1024.3 13.9 28 WSW 33 1022.7 2 Tu 3.2 14.8 0 N 46 19.09 10.6 54 WSW 15 1025.8 10.4 51 NNW 17 1021.4 3 We 5.6 10.8 0.8 SSW 57 12.21 6.0 100 SSW 36 1011.2 91 63 SSW 28 1013.6 4 Th 3.0 12.6 0.2 S 33 10.39 5.3 94 WSW 24 1022.1 8.8 68 SE 13 1021.8 5 Fr 2.9 12.3 0 NNW 30 14.58 7.9 60 ESE 6 1026.9 10.6 56 NNE 24 1025.5 6 Sa -1.4 13.2 0 WWW 28 13.36 7.8 69 NW 13 1026.0 11.2 54 NNW 15 1024.2 7 Su 0.9 12.7 0 NNE 35 10.28 7.2 76 NNE 13 1025.9 11.6 54 NNW 15 1024.2 8 Mo -0.6 15.1 0 NW 26 11.43 8.2 71 ENE 9 1022.1 12.3 64 NW 11 1019.7 9 Tu 6.1 11.4 0.2 SW 54 12.31 9.0 100 WNW 17 1013.0 7.6 81 SSW 39 1013.6 10 We -2.0 8.4 0.8 SSE 54 23.59 0.2 88 SSE 28 1025.2 7.0 53 ESE 15 1026.2 11 Th -6.3 13.9 0 ESE 31 13.43 5.6 82 SSW 7 1026.9 12.4 33 SE 22 1026.6 12 Fr 1.2 12.2 0 NE 31 08.21 7.5 79 NNE 19 1029.4 11.7 64 NNE 17 1028.7 13 Sa 2.3 13.3 0 NNE 41 09.36 7.3 100 NNE 7 1028.1 12.4 61 NNE 19 1027.0 14 Su 3.5 12.1 0.4 NNE 48 20.51 7.7 100 NNE 17 1026.6 10.8 100 NNE 20 1023.8 15.1 70 NNE 24 1022.4 15 Mo 7.7 16.0 0.6 N 41 09.37 10.7 100 NNE 17 1026.6 10.8 100 NNE 20 1024.4 NNE 20 1024.4 11.6 10.0 NNW 30 08.31 11.8 100 NNE 13 1022.6 10.7 100 NNW 21 116.6 4 NNW 13 1010.5 11.9 Fr 6.3 14.1 5.0 NNE 26 08.33 12.4 100 NE 13 1022.6 10.7 100 NNW 21 116.6 10.7 100 NNW 22 1024.4 We 3.6 11.1 0.2 WSW 33 07:54 1.4 84 WSW 26 1019.9 9.1 55 E 15 1021.0 25 Th 0.4 12.1 0 NNW 52 07:57 4.5 85 NNW 28 1017.2 11.4 51 W 22 1014.0 NNW 52 07:57 4.5 85 NNW 26 1019.9 9.1 55 E 15 1021.0 28 NW 43 21:37 1.2 81 SW 20 1017.6 10.5 50 ENE 13 1014.5 29 Mo -0.3 15.0 0 SW 43 21:37 1.2 81 SW 20 1017.6 10.5 50 ENE 13 1014.7 29 Mo -0.3 15.0 0 WSW 56 14:25 9.0 58 W 17 1013.3 14.8 46 W 35 6101.7 20 NNE 24 1017.2	Date	Day	Min	Max	Kain	⊏vap	Sun	Dir	Spd	Time	Temp	RH	Cld	Dir	Spd	MSLP	Temp	RH	Cld	Dir	Spd	MSLP	
2 Tu 3.2 14.8 0			°C	°C	mm	mm	hours		km/h	local	°C	%	8 <sup>th</sup>		km/h	hPa	°C	%	8 <sup>th</sup>		km/h	hPa	
3 We 5.6 10.8 0.8 SSW 57 12:21 6.0 100 SSW 35 1011.2 9.1 63 SSW 28 1013.6 4 Th 3.0 12.6 0.2 S 33 10:39 53. 94 WSW 24 1022.1 8.8 68 SE 13 1021.8 5 Fr. 2.9 12.3 0 NNW 30 14:58 7.9 60 ESE 6 1026.9 10.6 56 NNE 24 1025.5 6 Sa -1.4 13.2 0 WNW 28 13:36 7.8 69 NW 13 1026.0 11.2 54 NNW 15 1024.2 7 Su 0.9 12.7 0 NNE 35 10:28 7.2 76 NNE 13 1025.9 11.6 54 NNW 17 1024.5 8 Mo 0.6 15.1 0 NW 26 11:43 82. 71 ENE 9 1022.1 12.3 64 NW 11 1019.7 9 Tu 6.1 11.4 0.2 SW 54 12:31 9.0 100 WNW 17 1013.0 7.6 81 SSW 39 1013.6 10 We 2.0 8.4 0.8 SSE 54 23:59 0.2 88 SSE 28 1025.2 7.0 53 ESE 15 1026.2 11 Th 6.3 13.9 0 ESE 31 13:43 5.6 82 SSW 7 1026.9 12.4 33 SE 22 1026.6 12 Fr 1.2 12.2 0 NE 31 08:21 7.5 79 NNE 19 1029.4 11.7 64 NNE 17 1027.0 14 Su 3.5 12.1 0.4 NNE 48 20:51 7.7 100 NNE 7 1028.1 12.4 61 NNE 19 1027.0 14 Su 3.5 12.1 0.4 NNE 48 20:51 7.7 100 NNE 7 1028.1 12.4 61 NNE 19 1027.0 14 Su 3.5 12.1 0.4 NNE 30 08:31 11.8 100 NNE 13 1020.1 16.7 64 N NNE 20 1024.4 15 Mo 7.7 16.0 0.6 NA 41 09:37 10.7 100 NNE 13 1020.1 16.7 64 N NNE 20 1024.4 15 Mo 7.7 16.0 0.6 NNE 30 08:31 11.8 100 NNE 13 1020.1 16.7 64 N NNE 20 1024.6 18 Th 6.2 12.2 5.8 N 35 12:10 9.8 100 NNE 13 1020.1 16.7 64 N NNW 21 1014.6 18 Th 6.2 12.2 5.8 N 35 12:10 9.8 100 NNE 13 1020.1 16.7 64 N NNW 21 1014.6 18 Th 6.2 12.2 5.8 N 35 12:10 NNW 46 22:20 9.5 100 WNW 15 1013.5 11.9 98 NW 20 1011.5 20 Sa 7.1 11.6 4.4 NNW 59 02:25 9.1 91 N 17 1007.8 11.0 64 SW 26 1010.5 20 Mo 23 Tu 4.9 11.8 8.6 N 54 01:52 5.0 100 WNW 28 1009.0 10.2 64 W 30 1006.2 24 We 3.6 11.1 0.2 WSW 33 07:54 1.4 84 WSW 26 1019.9 9.1 55 E 15 1021.0 25 Th 0.4 12.1 0 NNW 52 07:57 4.5 85 NNW 28 1017.5 7 14.1 39 NNE 24 1002.5 13 Tu 4.9 11.8 8.6 N 54 01:52 5.3 93 WSW 24 1007.1 5.0 100 SW 44 1008.5 28 Su -3.3 12.8 1.0 SW 43 23:30 5.4 78 SW 17 1015.7 14.1 39 NNE 24 1014.2 5.3 10 NNE 24 1014.5 50 NNE 24 1014.5 50 NNW 25 1014.5 50 NNW 26 1014.5 50 NNW 26 1014.5 50 NNW 26 1014.7 50 NNE 24 1014.5 50 NNW 26 1014.5 50	1	Мо	-4.2	15.1	0			W	52	13:05	12.7	28		W	22	1024.3	13.9	28		WSW	33	1022.7	
4 Th -3.0 12.6 0.2 S 33 10:39 5.3 94 WSW 24 1022.1 8.8 68 SE 13 1021.8 5 Fr -2.9 12.3 0 NNW 30 14:58 7.9 60 ESE 6 1026.9 10.6 56 NNE 24 1025.5 6 Sa -1.4 13.2 0 WNW 28 13:36 7.8 69 NW 13 1026.0 11.2 54 NNW 15 1024.5 7 Su 0.9 12.7 0 NNE 35 10:28 7.2 76 NNE 13 1025.9 11.6 54 NNW 17 1024.5 8 Mo -0.6 15.1 0 NW 26 11:43 8.2 71 ENE 9 1022.1 12.3 64 NW 11 1019.7 9 Tu 6.1 11.4 0.2 SW 54 12:31 9.0 100 WNW 17 1013.0 7.6 81 SSW 39 1013.6 10 We -2.0 8.4 0.8 SSE 54 23:59 0.2 88 SSE 28 1025.2 7.0 53 ESE 15 1026.2 11 Th -6.3 13.9 0 ESE 31 13:43 5.6 82 SSW 7 1026.9 12.4 33 SE 22 1026.6 12 Fr 1.2 12.2 0 NE 31 08:21 7.5 79 NNE 19 1029.4 11.7 64 NNE 17 1028.7 13 Sa 2.3 13.3 0 NNE 41 09:36 7.3 100 NNE 7 1028.1 12.4 61 NNE 19 1027.0 14 Su 3.5 12.1 0.4 NNE 48 20:51 7.7 100 NNE 7 1026.6 10.8 100 NNE 20 1024.4 15 Mo 7.7 16.0 0.6 N 41 09:37 10.7 100 NNE 17 1026.6 10.8 100 NNE 24 1022.5 16 Tu 8.9 19.0 0 NNE 30 08:31 11.8 100 NNE 13 102.0 1 16.7 64 N 17 1018.0 17 We 8.7 13.3 0.4 NNE 48 20:51 7.7 100 NNE 13 102.0 1 16.7 64 N 17 1018.0 17 We 8.7 13.3 0.4 NNE 48 20:51 7.7 100 NNE 13 102.0 1 16.7 64 N 17 1018.0 17 We 8.7 13.3 0.4 NNE 48 20:52 0 9.5 100 WNW 15 1013.5 11.9 98 NW 20 1011.5 20 Sa 7.1 11.6 4.4 NNE 48 20:22 9.5 100 WNW 15 1013.5 11.9 98 NW 20 1011.5 20 Sa 7.1 11.6 4.4 NNW 59 02:25 9.1 91 N 17 1007.8 11.0 64 SW 26 1010.5 21 Su 2.7 16.6 0 E 30 12:12 8.7 87 NNW 7 1016.4 15.2 51 E 9 1014.5 21 Su 2.7 16.6 0 E 30 12:12 8.7 87 NNW 7 1016.4 15.2 51 E 9 1014.5 21 Su 2.7 16.6 0 WSW 33 07:54 1.4 84 WSW 26 1019.9 9.1 55 E 15 1021.0 25 Th 0.4 12.1 0 NNW 52 07:57 4.5 85 NNW 28 1017.2 11.4 51 W 2 2 1014.0 27 Sa 1.4 9.9 0 SW 67 14:12 5.3 93 WSW 24 1007.1 5.0 100 SW 44 1008.5 28 Su 3.3 12.8 1.0 SW 43 23:30 5.4 78 SW 17 1018.7 14.1 39 NNE 24 1007.5 30 Tu 0.5 18.0 0 WSW 52 01:25 9.0 58 W 19 1013.3 14.8 46 W 35 1010.7 30 Tu 0.5 18.0 0 WSW 56 14:25 9.0 58 W 19 1013.3 14.8 46 W 35 1010.7 30 Tu 0.5 18.0 0 WSW 56 14:25 9.0 58 W 19 1013.3 14.8 46 W 35 1010.7 30 Tu 0.5 18.0 0 WSW 56 14:25 9.0 58 W 19 1013.3 14.8 46 W 35 1010.7 30 Tu 0.5 18.0 0 WSW 56 14:25	2	Tu	3.2	14.8	0			N	46	19:09	10.6	54		WSW	15	1025.8	10.4	51		NNW	17	1021.4	
5 Fr -2.9 12.3 0 NNW 30 14:58 7.9 60 ESE 6 1026.9 10.6 56 NNE 24 1025.5 6 Sa -1.4 13.2 0 WNW 28 13:36 7.8 69 NW 13 1026.0 11.2 54 NNW 15 1024.2 7 Su 0.9 12.7 0 NNE 35 10:28 7.2 76 NNE 13 1025.9 11.6 54 NNW 15 1024.2 8 Mo -0.6 15.1 0 NW 26 11:43 8.2 71 ENE 9 1022.1 12.3 64 NW 11 1019.7 9 Tu 6.1 11.4 0.2 SW 54 12:31 9.0 100 WNW 17 1013.0 7.6 81 SSW 39 1013.6 10 We -2.0 8.4 0.8 SSE 54 23:59 0.2 88 SSE 28 1025.2 7.0 53 ESE 15 1026.2 11 Th -6.3 13.9 0 ESE 31 13:43 5.6 82 SSW 7 1026.9 12.4 33 SE 22 1026.6 12 Fr 1.2 12.2 0 NE 31 08:21 7.5 79 NNE 19 1029.4 11.7 64 NNE 17 1028.7 13 Sa 2.3 13.3 0 NNE 41 09:36 7.3 100 NNE 7 1028.1 12.4 61 NNE 19 1027.0 14 Su 3.5 12.1 0.4 NNE 48 20:51 7.7 100 NNE 7 1028.1 12.4 61 NNE 19 1027.0 14 Su 3.5 12.1 0.4 NNE 48 20:51 7.7 100 NNE 17 1026.6 10.8 100 NNE 20 1024.4 15 Mo 7.7 16.0 0.6 N 41 09:37 10.7 100 NNE 13 1020.1 16.7 64 N 17 1018.0 17 We 8.7 13.3 0.4 NNE 26 08:33 12.4 100 NNE 13 1020.1 16.7 64 N 17 1018.0 17 We 8.7 13.3 0.4 NNE 26 08:33 12.4 100 NNE 13 1012.6 10.7 100 NNW 2 1014.6 18 Th 6.2 12.2 5.8 N 35 12:10 9.8 100 NNE 13 1012.6 10.7 100 NNW 13 1010.9 19 Fr 6.3 14.1 5.0 NNE 46 22:20 9.5 100 WNW 15 1013.5 11.9 98 NW 20 1011.5 20 Sa 7.1 11.6 4.4 NNW 59 02:25 9.1 91 NNW 7 1016.4 15.2 51 E 9 1014.5 22 Mo -1.1 14.4 0 NNW 59 02:25 9.1 91 NNW 7 1016.4 15.2 51 E 9 1014.5 22 Mo -1.1 14.4 0 NNW 52 02:49 10.1 68 NNW 7 1016.4 15.2 51 E 9 1014.5 25 Th 0.4 12.1 0 NNW 52 02:55 1.4 48 WSW 26 1019.9 9.1 55 E 15 1021.0 25 Th 0.4 12.1 0 NNW 52 07:57 4.5 85 NNW 28 1017.2 11.4 51 W 22 1014.0 26 Fr 0.4 10.6 0 WSW 52 01:25 2.3 88 WSW 26 1013.7 9.4 52 WSW 20 1014.0 26 Fr 0.4 10.6 0 WSW 52 01:25 2.3 88 WSW 26 1013.7 9.4 52 WSW 20 1014.0 27 Sa 1.4 9.9 0 SW 67 14:12 5.3 93 WSW 24 1007.1 5.0 100 SW 44 1008.5 28 Su -3.3 12.8 1.0 SW 43 23:30 5.4 78 SW 17 1018.7 14.1 39 NNE 24 1007.2 30 Tu 0.5 18.0 0 WSW 56 14:25 9.0 58 W 19 1013.3 14.8 46 W 35 1010.7	3	We	5.6	10.8	0.8			SSW	57	12:21	6.0	100		SSW	35	1011.2	9.1	63		SSW	28	1013.6	
6 Sa -1.4 13.2 0	4	Th	-3.0	12.6	0.2			S	33	10:39	5.3	94		WSW			8.8	68		SE	13	1021.8	
7 Su 0.9 12.7 0 NNE 35 10:28 7.2 76 NNE 13 1025.9 11.6 54 NNW 17 1024.5 8 Mo -0.6 15.1 0 NW 26 11:43 8.2 71 ENE 9 1022.1 12.3 64 NW 11 1019.7 9 Tu 6.1 11.4 0.2 SW 54 12:31 9.0 100 WNW 17 1013.0 7.6 81 SSW 39 1013.6 10 We -2.0 8.4 0.8 SSE 54 23:59 0.2 88 SSE 28 1025.2 7.0 53 ESE 15 1026.2 11 Th -6.3 13.9 0 ESE 31 13:43 5.6 82 SSW 7 1026.9 12.4 33 SE 22 1026.6 12 Fr 1.2 12.2 0 NE 31 08:21 7.5 79 NNE 19 1029.4 11.7 64 NNE 17 1028.7 13 Sa 2.3 13.3 0 NNE 41 09:36 7.3 100 NNE 7 1028.1 12.4 61 NNE 19 1027.0 14 Su 3.5 12.1 0.4 NNE 48 20:51 7.7 100 NNE 7 1028.1 12.4 61 NNE 20 1022.4 15 Mo 7.7 16.0 0.6 N4 109:37 10.7 100 NNE 20 1023.8 15.1 70 NNE 24 1022.5 16 Tu 8.9 19.0 NNE 30 08:31 11.8 100 NNE 13 1020.1 16.7 64 N 17 1018.0 17 We 8.7 13.3 0.4 NNE 26 08:33 12.4 100 NE 17 1015.4 11.6 100 NNW 2 1014.6 18 Th 6.2 12.2 5.8 N 35 12:10 9.8 100 NNE 13 1012.6 10.7 100 NNW 13 1010.9 19 Fr 6.3 14.1 5.0 NNE 46 22:20 9.5 100 WNW 15 1013.5 11.9 98 NW 20 1011.5 20 Sa 7.1 11.6 4.4 NNW 59 02:25 9.1 91 N 17 1007.8 11.0 64 SW 26 1010.5 21 Su -2.7 16.6 0 E 30 12:12 8.7 87 NNW 7 1016.4 15.2 51 E 9 1014.5 21 Su -2.7 16.6 0 E 30 12:12 8.7 87 NNW 7 1016.4 15.2 51 E 9 1014.5 22 Mo -1.1 14.4 0 NNW 52 02:55 5.0 100 WNW 15 1013.5 11.9 98 NW 20 1011.5 22 Mo -1.1 14.4 0 NNW 52 02:55 9.1 91 N 17 1007.8 11.0 64 SW 26 1010.5 21 Su -2.7 16.6 0 E 30 12:12 8.7 87 NNW 7 1016.4 15.2 51 E 9 1014.5 25 Th 0.4 12.1 0 NNW 52 07:57 4.5 85 NNW 28 1017.2 11.4 51 W 22 1014.0 25 Th 0.4 12.1 0 NNW 52 07:57 4.5 85 NNW 28 1017.2 11.4 51 W 22 1014.0 26 Fr 0.4 10.6 0 WSW 52 07:57 4.5 85 NNW 26 1013.7 9.4 52 WSW 20 1014.0 26 Fr 0.4 10.6 0 WSW 52 07:57 4.5 85 NNW 26 1013.7 9.4 52 WSW 20 1014.0 27 Sa 1.4 9.9 0 SW 43 21:37 1.2 81 SW 20 1017.6 10.5 50 ENE 13 1014.9 30 Tu 0.5 18.0 0 WSW 56 14:25 9.0 58 W 19 1013.3 14.8 46 W 35 1010.7	5	Fr	-2.9	12.3	0			NNW	30	14:58	7.9	60		ESE	6	1026.9	10.6	56		NNE	24	1025.5	
8 Mo -0.6 15.1 0	6	Sa	-1.4	13.2	0			WNW	28	13:36	7.8	69		NW	13	1026.0	11.2	54		NNW	15	1024.2	
9 Tu 6.1 11.4 0.2 SW 54 12:31 9.0 100 WNW 17 1013.0 7.6 81 SSW 39 1013.6 10 We 2.0 8.4 0.8 SSE 54 23:59 0.2 88 SSE 28 1025.2 7.0 53 ESE 15 1026.2 11 Th 6.3 13.9 0 ESE 31 13:43 5.6 82 SSW 7 1026.9 12.4 33 SE 22 1026.6 12 Fr 1.2 12.2 0 NE 31 08:21 7.5 79 NNE 19 1029.4 11.7 64 NNE 17 1028.7 13 Sa 2.3 13.3 0 NNE 41 09:36 7.3 100 NNE 7 1028.1 12.4 61 NNE 19 1027.0 14 Su 3.5 12.1 0.4 NNE 48 20:51 7.7 100 NNE 17 1026.6 10.8 100 NNE 20 1024.4 15 Mo 7.7 16.0 0.6 N 41 09:37 10.7 100 NNE 20 1023.8 15.1 70 NNE 24 1022.5 16 Tu 8.9 19.0 0 NNE 30 08:31 11.8 100 NNE 13 1020.1 16.7 64 N 17 1018.0 17 We 8.7 13.3 0.4 NNE 26 08:33 12.4 100 NE 17 1015.4 11.6 100 NNW 2 1014.6 18 Th 6.2 12.2 5.8 N 35 12:10 9.8 100 NNE 13 1012.6 10.7 100 NNW 13 1010.9 19 Fr 6.3 14.1 5.0 NNE 46 22:20 9.5 100 WNW 15 1013.5 11.9 98 NW 20 1011.5 20 Sa 7.1 11.6 4.4 NNW 59 02:25 9.1 91 N 17 1007.8 11.0 64 SW 26 1010.5 21 Su -2.7 16.6 0 E 30 12:12 8.7 87 NNW 7 1016.4 15.2 51 E 9 1014.5 22 Mo -1.1 14.4 0 NNW 52 02:49 10.1 68 NNW 17 1012.1 12.2 65 NNW 20 1010.7 23 Tu 4.9 11.8 8.6 N 54 01:52 50.100 WNW 28 1009.0 10.2 64 W 30 1008.6 24 We -3.6 11.1 0.2 WSW 33 07:54 1.4 84 WSW 26 1019.9 9.1 55 E 15 1021.0 25 Th 0.4 12.1 0 NNW 52 07:57 4.5 85 NNW 28 1017.2 11.4 51 W 22 1014.0 26 Fr 0.4 10.6 0 WSW 52 01:25 2.3 88 WSW 26 1013.7 9.4 52 WSW 20 1014.0 27 Sa 1.4 9.9 0 SW 67 14:12 5.3 93 WSW 24 1007.1 5.0 100 SW 44 1008.5 29 Mo -0.3 15.0 0 SW 43 23:30 5.4 78 SW 17 1018.7 14.1 39 NNE 24 1017.2 30 Tu 0.5 18.0 0 WSW 56 14:25 9.0 58 W 19 1013.3 14.8 46 W 35 1010.7	7	Su	0.9	12.7	0			NNE	35	10:28	7.2	76		NNE	13	1025.9	11.6	54		NNW	17	1024.5	
10 We -2.0 8.4 0.8 SSE 54 23:59 0.2 88 SSE 28 1025.2 7.0 53 ESE 15 1026.2 11 Th -6.3 13.9 0 ESE 31 13:43 5.6 82 SSW 7 1026.9 12.4 33 SE 22 1026.6 12 Fr 1.2 12.2 0 NE 31 08:21 7.5 79 NNE 19 1029.4 11.7 64 NNE 17 1028.7 13 Sa 2.3 13.3 0 NNE 41 09:36 7.3 100 NNE 7 1028.1 12.4 61 NNE 19 1027.4 15 Mo 7.7 16.0 0.6 N 41 09:37 10.7 100 NNE 20 1023.8 15.1 70 NNE 20 1024.4 15 Mo 7.7 16.0 0.6 N 41 09:37 10.7 100 NNE 20 1023.8 15.1 70 NNE 24 1022.5 16 Tu 8.9 19.0 0 NNE 30 08:31 11.8 100 NNE 13 1020.1 16.7 64 N 17 1018.0 17 We 8.7 13.3 0.4 NNE 26 08:33 12.4 100 NE 17 1015.4 11.6 100 NNW 2 1014.6 18 Th 6.2 12.2 5.8 N 35 12:10 9.8 100 NNE 13 1012.6 10.7 100 NNW 2 1014.6 18 Th 6.2 12.2 5.8 N 35 12:10 9.8 100 NNE 13 1012.6 10.7 100 NNW 13 1010.9 19 Fr 6.3 14.1 5.0 NNE 46 22:20 9.5 100 WNW 15 1013.5 11.9 98 NW 20 1011.5 20 Sa 7.1 11.6 4.4 NNW 59 02:25 9.1 91 N 17 1007.8 11.0 64 SW 26 1010.5 12 We -2.7 16.6 0 E 30 12:12 8.7 87 NNW 7 1016.4 15.2 51 E 9 1014.5 12 We -3.6 11.1 0.2 WSW 33 07:54 1.4 84 WSW 26 1019.9 9.1 55 E 15 1021.0 25 Th 0.4 12.1 0 NNW 52 07:57 4.5 85 NNW 28 1017.2 11.4 51 W 22 1014.0 27 Sa 1.4 9.9 0 SW 43 21:37 1.2 81 SW 20 1017.6 10.5 50 ENE 13 1014.9 12 Mo -0.3 15.0 0 SW 43 23:30 5.4 78 SW 17 1018.7 14.1 39 NNE 24 1017.2 10 NNE 90 0.3 15.0 0 SW 43 23:30 5.4 78 SW 17 1018.7 14.1 39 NNE 24 1017.2 10 0 NSW 56 14:25 9.0 58 W 19 1013.3 14.8 46 W 35 1010.7 10 0 NSW 56 1010.5 10 NSW 56 14:25 9.0 58 W 19 1013.3 14.8 46 W 35 1010.7 10 NSW 56 1010.5 10 NSW 56 14:25 9.0 58 W 19 1013.3 14.8 46 W 35 1010.7 100 NSW 56 1010.5 10.0 NSW 56 1010	8	Мо	-0.6	15.1	0			NW	26	11:43	8.2	71		ENE	9	1022.1	12.3	64		NW	11	1019.7	
11 Th 6.3 13.9 0 ESE 31 13.43 5.6 82 SSW 7 1026.9 12.4 33 SE 22 1026.6 12 Fr 1.2 12.2 0 NE 31 08:21 7.5 79 NNE 19 1029.4 11.7 64 NNE 17 1028.7 13 Sa 2.3 13.3 0 NNE 41 09:36 7.3 100 NNE 7 1028.1 12.4 61 NNE 19 1027.0 14 Su 3.5 12.1 0.4 NNE 48 20:51 7.7 100 NNE 17 1026.6 10.8 100 NNE 20 1024.4 15 Mo 7.7 16.0 0.6 N 41 09:37 10.7 100 NNE 20 1023.8 15.1 70 NNE 24 1025.1 16 Tu 8.9 19.0 0 NNE 30 08:31 11.8 100 NNE 13 1020.1 16.7 64 N 17 1018.0 17 We 8.7 13.3 0.4 NNE 26 08:33 12.4 100 NE 17 1015.4 11.6 100 NNW 2 1014.6 18 Th 6.2 12.2 5.8 N 35 12:10 9.8 100 NNE 13 1012.6 10.7 100 NNW 13 1010.9 19 Fr 6.3 14.1 5.0 NNE 46 22:20 9.5 100 WNW 15 1013.5 11.9 98 NW 20 1011.5 20 Sa 7.1 11.6 4.4 NNW 59 02:25 9.1 91 N 17 1007.8 11.0 64 SW 26 1010.5 21 Su -2.7 16.6 0 E 30 12:12 8.7 87 NNW 7 1016.4 15.2 51 E 9 1014.5 22 Mo -1.1 14.4 0 NNW 52 20:49 10.1 68 NNW 17 1012.1 12.2 65 NNW 20 1010.5 23 Tu 4.9 11.8 8.6 N 54 01:52 5.0 100 WNW 28 1009.0 10.2 64 W 30 1008.6 24 We -3.6 11.1 0.2 WSW 33 07:54 1.4 84 WSW 26 1019.9 9.1 55 E 15 1021.0 25 Th 0.4 12.1 0 NNW 52 07:57 4.5 85 NNW 28 1017.2 11.4 51 W 22 1014.0 26 Fr 0.4 10.6 0 WSW 52 07:57 4.5 85 NNW 28 1017.2 11.4 51 W 22 1014.0 26 Fr 0.4 10.6 0 WSW 52 07:57 4.5 85 NNW 28 1017.2 11.4 51 W 22 1014.0 28 Su -3.3 12.8 1.0 SW 43 21:37 1.2 81 SW 20 1017.6 10.5 50 ENE 13 1014.9 29 Mo -0.3 15.0 0 SW 43 23:30 5.4 78 SW 17 1018.7 14.1 39 NNE 24 1017.2 30 Tu 0.5 18.0 0 WSW 56 14:25 9.0 58 W 19 1013.3 14.8 46 W 35 1010.7	9	Tu	6.1	11.4	0.2			SW	54	12:31	9.0	100		WNW	17	1013.0	7.6	81		SSW	39	1013.6	
12 Fr 1.2 12.2 0 NE 31 08:21 7.5 79 NNE 19 1029.4 11.7 64 NNE 17 1028.7 13 Sa 2.3 13.3 0 NNE 41 09:36 7.3 100 NNE 7 1028.1 12.4 61 NNE 19 1027.0 14 Su 3.5 12.1 0.4 NNE 48 20:51 7.7 100 NNE 17 1026.6 10.8 100 NNE 20 1024.4 15 Mo 7.7 16.0 0.6 N 41 09:37 10.7 100 NNE 20 1023.8 15.1 70 NNE 24 1022.5 16 Tu 8.9 19.0 NNE 30 08:31 11.8 100 NNE 13 1020.1 16.7 64 N 17 1018.0 17 We 8.7 13.3 0.4 NNE 26 08:33 12.4 100 NE 13 1020.1 16.7 64 N 17 1018.0 18 Th 6.2 12.2 5.8 N 35 12:10 9.8 100 NNE 13 1012.6 10.7 100 NNW 2 1014.5 19 Fr 6.3 14.1 5.0 NNE 46 22:20 9.5 100 WNW 15 1013.5 11.9 98 NW 20 1011.5 20 Sa 7.1 11.6 4.4 NNW 59 02:25 9.1 91 N 17 1007.8 11.0 64 SW 26 1010.5 21 Su -2.7 16.6 0 E 30 12:12 8.7 87 NNW 7 1016.4 15.2 51 E 9 1014.5 12 We -3.6 11.1 0.2 WSW 33 07:54 1.4 84 WSW 26 1019.9 9.1 55 E 15 1021.0 25 Th 0.4 12.1 0 NNW 52 07:57 4.5 85 NNW 28 1019.9 9.1 55 E 15 1021.0 26 Fr 0.4 10.6 0 WSW 52 01:25 2.3 88 WSW 26 1013.7 9.4 52 WSW 20 1014.0 27 Sa 1.4 9.9 0 SW 43 21:37 1.2 81 SW 20 1017.6 10.5 50 ENE 13 1014.9 29 Mo -0.3 15.0 0 WSW 56 14:25 9.0 58 W 19 1013.3 14.8 46 W 35 1010.7 30 Tu 0.5 18.0 0 WSW 56 14:25 9.0 58 W 19 1013.3 14.8 46 W 35 1010.7	10	We	-2.0	8.4	8.0			SSE	54	23:59	0.2	88		SSE	28	1025.2	7.0	53		ESE	15	1026.2	
13 Sa 2.3 13.3 0 NNE 41 09:36 7.3 100 NNE 7 1028.1 12.4 61 NNE 19 1027.0 14 Su 3.5 12.1 0.4 NNE 48 20:51 7.7 100 NNE 17 1026.6 10.8 100 NNE 20 1024.4 15 Mo 7.7 16.0 0.6 N 41 09:37 10.7 100 NNE 20 1023.8 15.1 70 NNE 24 1022.5 16 Tu 8.9 19.0 NNE 30 08:31 11.8 100 NNE 13 1020.1 16.7 64 N 17 1018.0 17 We 8.7 13.3 0.4 NNE 26 08:33 12.4 100 NE 17 1015.4 11.6 100 NNW 2 1014.6 18 Th 6.2 12.2 5.8 N 35 12:10 9.8 100 NNE 13 1012.6 10.7 100 NNW 13 1010.9 19 Fr 6.3 14.1 5.0 NNE 46 22:20 9.5 100 WNW 15 1013.5 11.9 98 NW 20 1011.5 20 Sa 7.1 11.6 4.4 NNW 59 02:25 9.1 91 N 17 1007.8 11.0 64 SW 26 1010.5 21 Su -2.7 16.6 0 E 30 12:12 8.7 87 NNW 7 1016.4 15.2 51 E 9 1014.5 12 We -3.6 11.1 0.2 WSW 33 07:54 1.4 84 WSW 26 1019.9 9.1 55 E 15 1021.0 25 Th 0.4 12.1 0 NNW 52 07:57 4.5 85 NNW 28 1017.2 11.4 51 W 22 1014.0 26 Fr 0.4 10.6 0 WSW 52 01:25 2.3 88 WSW 26 1013.7 9.4 52 WSW 20 1010.2 28 W-3.3 12.8 1.0 SW 43 23:30 5.4 78 SW 17 1018.7 14.1 39 NNE 24 1017.2 30 Tu 0.5 18.0 0 WSW 56 14:25 9.0 58 W 19 1013.3 14.8 46 W 35 1010.7	11	Th	-6.3	13.9	0			ESE	31	13:43	5.6	82		SSW	7	1026.9	12.4	33		SE	22	1026.6	
14         Su         3.5         12.1         0.4         NNE         48         20:51         7.7         100         NNE         17         1026.6         10.8         100         NNE         20         1024.4           15         Mo         7.7         16.0         0.6         N         41         09:37         10.7         100         NNE         20         1023.8         15.1         70         NNE         24         1022.5           16         Tu         8.9         19.0         0         NNE         30         08:31         11.8         100         NNE         13         1020.1         16.7         64         N         17         1018.0           17         We         8.7         13.3         0.4         NNE         26         08:33         12.4         100         NE         17         1015.4         11.6         100         NNW         2         1014.6           18         Th         6.2         12.2         5.8         N         35         12:10         9.8         100         NNE         17         1015.4         11.6         100         NNW         2         1011.5         10.0         10.0 <t< td=""><td>12</td><td>Fr</td><td>1.2</td><td>12.2</td><td>0</td><td></td><td></td><td>NE</td><td>31</td><td>08:21</td><td>7.5</td><td>79</td><td></td><td>NNE</td><td>19</td><td>1029.4</td><td>11.7</td><td>64</td><td></td><td>NNE</td><td>17</td><td>1028.7</td></t<>	12	Fr	1.2	12.2	0			NE	31	08:21	7.5	79		NNE	19	1029.4	11.7	64		NNE	17	1028.7	
15 Mo 7.7 16.0 0.6	13	Sa	2.3	13.3	0			NNE	41	09:36	7.3	100		NNE	7	1028.1	12.4	61		NNE	19	1027.0	
16         Tu         8.9         19.0         0         NNE         30         08:31         11.8         100         NNE         13         1020.1         16.7         64         N         17         1018.0           17         We         8.7         13.3         0.4         NNE         26         08:33         12.4         100         NE         17         1015.4         11.6         100         NNW         2         1014.6           18         Th         6.2         12.2         5.8         N         35         12:10         9.8         100         NNE         13         1012.6         10.7         100         NNW         13         1010.9           19         Fr         6.3         14.1         5.0         NNE         46         22:20         9.5         100         WNW         15         1013.5         11.9         98         NW         20         1011.5           20         Sa         7.1         11.6         4.4         NNW         59         02:25         9.1         91         N         17         100.78         11.0         64         SW         26         1010.5         10.1         68         NNW<	14	Su	3.5	12.1	0.4			NNE	48	20:51	7.7	100		NNE	17	1026.6	10.8	100		NNE	20	1024.4	
17 We 8.7 13.3 0.4 NNE 26 08:33 12.4 100 NE 17 1015.4 11.6 100 NNW 2 1014.6 18 Th 6.2 12.2 5.8 N 35 12:10 9.8 100 NNE 13 1012.6 10.7 100 NNW 13 1010.9 19 Fr 6.3 14.1 5.0 NNE 46 22:20 9.5 100 WNW 15 1013.5 11.9 98 NW 20 1011.5 20 Sa 7.1 11.6 4.4 NNW 59 02:25 9.1 91 N 17 1007.8 11.0 64 SW 26 1010.5 21 Su -2.7 16.6 0 E 30 12:12 8.7 87 NNW 7 1016.4 15.2 51 E 9 1014.5 22 Mo -1.1 14.4 0 NNW 52 20:49 10.1 68 NNW 17 1012.1 12.2 65 NNW 20 1010.7 23 Tu 4.9 11.8 8.6 N 54 01:52 5.0 100 WNW 28 1009.0 10.2 64 W 30 1008.6 24 We -3.6 11.1 0.2 WSW 33 07:54 1.4 84 WSW 26 1019.9 9.1 55 E 15 1021.0 25 Th 0.4 12.1 0 NNW 52 07:57 4.5 85 NNW 28 1017.2 11.4 51 W 22 1014.0 26 Fr 0.4 10.6 0 WSW 52 01:25 2.3 88 WSW 26 1013.7 9.4 52 WSW 20 1014.0 27 Sa 1.4 9.9 0 SW 67 14:12 5.3 93 WSW 24 1007.1 5.0 100 SW 44 1008.5 28 Su -3.3 12.8 1.0 SW 43 21:37 1.2 81 SW 20 1017.6 10.5 50 ENE 13 1014.9 29 Mo -0.3 15.0 0 WSW 56 14:25 9.0 58 W 19 1013.3 14.8 46 W 35 1010.7	15	Мо	7.7	16.0	0.6			N	41	09:37	10.7	100		NNE	20	1023.8	15.1	70		NNE	24	1022.5	
18 Th 6.2 12.2 5.8 N 35 12:10 9.8 100 NNE 13 1012.6 10.7 100 NNW 13 1010.9 19 Fr 6.3 14.1 5.0 NNE 46 22:20 9.5 100 WNW 15 1013.5 11.9 98 NW 20 1011.5 20 Sa 7.1 11.6 4.4 NNW 59 02:25 9.1 91 N 17 1007.8 11.0 64 SW 26 1010.5 21 Su 2.7 16.6 0 E 30 12:12 8.7 87 NNW 7 1016.4 15.2 51 E 9 1014.5 22 Mo -1.1 14.4 0 NNW 52 20:49 10.1 68 NNW 17 1012.1 12.2 65 NNW 20 1010.7 23 Tu 4.9 11.8 8.6 N 54 01:52 5.0 100 WNW 28 1009.0 10.2 64 W 30 1008.6 24 We -3.6 11.1 0.2 WSW 33 07:54 1.4 84 WSW 26 1019.9 9.1 55 E 15 1021.0 25 Th 0.4 12.1 0 NNW 52 07:57 4.5 85 NNW 28 1017.2 11.4 51 W 22 1014.0 26 Fr 0.4 10.6 0 WSW 52 01:25 2.3 88 WSW 26 1013.7 9.4 52 WSW 20 1014.0 27 Sa 1.4 9.9 0 SW 67 14:12 5.3 93 WSW 24 1007.1 5.0 100 SW 44 1008.5 28 Su -3.3 12.8 1.0 SW 43 21:37 1.2 81 SW 20 1017.6 10.5 50 ENE 13 1014.9 29 Mo -0.3 15.0 0 WSW 56 14:25 9.0 58 W 19 1013.3 14.8 46 W 35 1010.7	16	Tu	8.9	19.0	0			NNE	30	08:31	11.8	100		NNE	13	1020.1	16.7	64		N	17	1018.0	
19 Fr 6.3 14.1 5.0 NNE 46 22:20 9.5 100 WNW 15 1013.5 11.9 98 NW 20 1011.5 20 Sa 7.1 11.6 4.4 NNW 59 02:25 9.1 91 N 17 1007.8 11.0 64 SW 26 1010.5 21 Su -2.7 16.6 0 E 30 12:12 8.7 87 NNW 7 1016.4 15.2 51 E 9 1014.5 22 Mo -1.1 14.4 0 NNW 52 20:49 10.1 68 NNW 17 1012.1 12.2 65 NNW 20 1010.7 23 Tu 4.9 11.8 8.6 N 54 01:52 5.0 100 WNW 28 1009.0 10.2 64 W 30 1008.6 24 We -3.6 11.1 0.2 WSW 33 07:54 1.4 84 WSW 26 1019.9 9.1 55 E 15 1021.0 25 Th 0.4 12.1 0 NNW 52 07:57 4.5 85 NNW 28 1017.2 11.4 51 W 22 1014.0 26 Fr 0.4 10.6 0 WSW 52 01:25 2.3 88 WSW 26 1013.7 9.4 52 WSW 20 1014.0 27 Sa 1.4 9.9 0 SW 67 14:12 5.3 93 WSW 24 1007.1 5.0 100 SW 44 1008.5 28 Su -3.3 12.8 1.0 SW 43 21:37 1.2 81 SW 20 1017.6 10.5 50 ENE 13 1014.9 29 Mo -0.3 15.0 0 WSW 56 14:25 9.0 58 W 19 1013.3 14.8 46 W 35 1010.7	17	We	8.7	13.3	0.4			NNE	26	08:33	12.4	100		NE	17	1015.4	11.6	100		NNW	2	1014.6	
20 Sa 7.1 11.6 4.4 NNW 59 02:25 9.1 91 N 17 1007.8 11.0 64 SW 26 1010.5 21 Su -2.7 16.6 0 E 30 12:12 8.7 87 NNW 7 1016.4 15.2 51 E 9 1014.5 22 Mo -1.1 14.4 0 NNW 52 20:49 10.1 68 NNW 17 1012.1 12.2 65 NNW 20 1010.7 23 Tu 4.9 11.8 8.6 N 54 01:52 5.0 100 WNW 28 1009.0 10.2 64 W 30 1008.6 24 We -3.6 11.1 0.2 WSW 33 07:54 1.4 84 WSW 26 1019.9 9.1 55 E 15 1021.0 25 Th 0.4 12.1 0 NNW 52 07:57 4.5 85 NNW 28 1017.2 11.4 51 W 22 1014.0 26 Fr 0.4 10.6 0 WSW 52 01:25 2.3 88 WSW 26 1013.7 9.4 52 WSW 20 1014.0 27 Sa 1.4 9.9 0 SW 67 14:12 5.3 93 WSW 24 1007.1 5.0 100 SW 44 1008.5 28 Su -3.3 12.8 1.0 SW 43 21:37 1.2 81 SW 20 1017.6 10.5 50 ENE 13 1014.9 29 Mo -0.3 15.0 0 SW 43 23:30 5.4 78 SW 17 1018.7 14.1 39 NNE 24 1017.2 30 Tu 0.5 18.0 0 WSW 56 14:25 9.0 58 W 19 1013.3 14.8 46 W 35 1010.7	18	Th	6.2	12.2	5.8			N	35	12:10	9.8	100		NNE	13	1012.6	10.7	100		NNW	13	1010.9	
21 Su -2.7 16.6 0 E 30 12:12 8.7 87 NNW 7 1016.4 15.2 51 E 9 1014.5 22 Mo -1.1 14.4 0 NNW 52 20:49 10.1 68 NNW 17 1012.1 12.2 65 NNW 20 1010.7 23 Tu 4.9 11.8 8.6 N 54 01:52 5.0 100 WNW 28 1009.0 10.2 64 W 30 1008.6 24 We -3.6 11.1 0.2 WSW 33 07:54 1.4 84 WSW 26 1019.9 9.1 55 E 15 1021.0 25 Th 0.4 12.1 0 NNW 52 07:57 4.5 85 NNW 28 1017.2 11.4 51 W 22 1014.0 26 Fr 0.4 10.6 0 WSW 52 01:25 2.3 88 WSW 26 1013.7 9.4 52 WSW 20 1014.0 27 Sa 1.4 9.9 0 SW 67 14:12 5.3 93 WSW 24 1007.1 5.0 100 SW 44 1008.5 28 Su -3.3 12.8 1.0 SW 43 21:37 1.2 81 SW 20 1017.6 10.5 50 ENE 13 1014.9 29 Mo -0.3 15.0 0 SW 43 23:30 5.4 78 SW 17 1018.7 14.1 39 NNE 24 1017.2 30 Tu 0.5 18.0 0 WSW 56 14:25 9.0 58 W 19 1013.3 14.8 46 W 35 1010.7	19	Fr	6.3	14.1	5.0			NNE	46	22:20	9.5	100		WNW	15	1013.5	11.9	98		NW	20	1011.5	
22 Mo -1.1 14.4 0 NNW 52 20:49 10.1 68 NNW 17 1012.1 12.2 65 NNW 20 1010.7 23 Tu 4.9 11.8 8.6 N 54 01:52 5.0 100 WNW 28 1009.0 10.2 64 W 30 1008.6 24 We -3.6 11.1 0.2 WSW 33 07:54 1.4 84 WSW 26 1019.9 9.1 55 E 15 1021.0 25 Th 0.4 12.1 0 NNW 52 07:57 4.5 85 NNW 28 1017.2 11.4 51 W 22 1014.0 26 Fr 0.4 10.6 0 WSW 52 01:25 2.3 88 WSW 26 1013.7 9.4 52 WSW 20 1014.0 27 Sa 1.4 9.9 0 SW 67 14:12 5.3 93 WSW 24 1007.1 5.0 100 SW 44 1008.5 28 Su -3.3 12.8 1.0 SW 43 21:37 1.2 81 SW 20 1017.6 10.5 50 ENE 13 1014.9 29 Mo -0.3 15.0 0 SW 43 23:30 5.4 78 SW 17 1018.7 14.1 39 NNE 24 1017.2 30 Tu 0.5 18.0 0 WSW 56 14:25 9.0 58 W 19 1013.3 14.8 46 W 35 1010.7	20	Sa	7.1	11.6	4.4			NNW	59	02:25	9.1	91		N	17	1007.8	11.0	64		SW	26	1010.5	
23 Tu 4.9 11.8 8.6 N 54 01:52 5.0 100 WNW 28 1009.0 10.2 64 W 30 1008.6 24 We -3.6 11.1 0.2 WSW 33 07:54 1.4 84 WSW 26 1019.9 9.1 55 E 15 1021.0 25 Th 0.4 12.1 0 NNW 52 07:57 4.5 85 NNW 28 1017.2 11.4 51 W 22 1014.0 26 Fr 0.4 10.6 0 WSW 52 01:25 2.3 88 WSW 26 1013.7 9.4 52 WSW 20 1014.0 27 Sa 1.4 9.9 0 SW 67 14:12 5.3 93 WSW 24 1007.1 5.0 100 SW 44 1008.5 28 Su -3.3 12.8 1.0 SW 43 21:37 1.2 81 SW 20 1017.6 10.5 50 ENE 13 1014.9 29 Mo -0.3 15.0 0 SW 43 23:30 5.4 78 SW 17 1018.7 14.1 39 NNE 24 1017.2 30 Tu 0.5 18.0 0 WSW 56 14:25 9.0 58 W 19 1013.3 14.8 46 W 35 1010.7	21	Su	-2.7	16.6	0			E	30	12:12	8.7	87		NNW	7	1016.4	15.2	51		E	9	1014.5	
24 We -3.6 11.1 0.2 WSW 33 07:54 1.4 84 WSW 26 1019.9 9.1 55 E 15 1021.0 25 Th 0.4 12.1 0 NNW 52 07:57 4.5 85 NNW 28 1017.2 11.4 51 W 22 1014.0 26 Fr 0.4 10.6 0 WSW 52 01:25 2.3 88 WSW 26 1013.7 9.4 52 WSW 20 1014.0 27 Sa 1.4 9.9 0 SW 67 14:12 5.3 93 WSW 24 1007.1 5.0 100 SW 44 1008.5 28 Su -3.3 12.8 1.0 SW 43 21:37 1.2 81 SW 20 1017.6 10.5 50 ENE 13 1014.9 29 Mo -0.3 15.0 0 SW 43 23:30 5.4 78 SW 17 1018.7 14.1 39 NNE 24 1017.2 30 Tu 0.5 18.0 0 WSW 56 14:25 9.0 58 W 19 1013.3 14.8 46 W 35 1010.7	22	Мо	-1.1	14.4	0			NNW	52	20:49	10.1	68		NNW	17	1012.1	12.2	65		NNW	20	1010.7	
25 Th 0.4 12.1 0 NNW 52 07:57 4.5 85 NNW 28 1017.2 11.4 51 W 22 1014.0   26 Fr 0.4 10.6 0 WSW 52 01:25 2.3 88 WSW 26 1013.7 9.4 52 WSW 20 1014.0   27 Sa 1.4 9.9 0 SW 67 14:12 5.3 93 WSW 24 1007.1 5.0 100 SW 44 1008.5   28 Su -3.3 12.8 1.0 SW 43 21:37 1.2 81 SW 20 1017.6 10.5 50 ENE 13 1014.9   29 Mo -0.3 15.0 0 SW 43 23:30 5.4 78 SW 17 1018.7 14.1 39 NNE 24 1017.2   30 Tu 0.5 18.0 0 WSW 56 14:25 9.0 58 W 19 1013.3 14.8 46 W 35 1010.7	23	Tu	4.9	11.8	8.6			N	54	01:52	5.0	100		WNW	28	1009.0	10.2	64		W	30	1008.6	
26 Fr 0.4 10.6 0 WSW 52 01:25 2.3 88 WSW 26 1013.7 9.4 52 WSW 20 1014.0 27 Sa 1.4 9.9 0 SW 67 14:12 5.3 93 WSW 24 1007.1 5.0 100 SW 44 1008.5 28 Su -3.3 12.8 1.0 SW 43 21:37 1.2 81 SW 20 1017.6 10.5 50 ENE 13 1014.9 29 Mo -0.3 15.0 0 SW 43 23:30 5.4 78 SW 17 1018.7 14.1 39 NNE 24 1017.2 30 Tu 0.5 18.0 0 WSW 56 14:25 9.0 58 W 19 1013.3 14.8 46 W 35 1010.7	24	We	-3.6	11.1	0.2			WSW	33	07:54	1.4	84		WSW	26	1019.9	9.1	55		E	15	1021.0	
27 Sa 1.4 9.9 0 SW 67 14:12 5.3 93 WSW 24 1007.1 5.0 100 SW 44 1008.5 28 Su -3.3 12.8 1.0 SW 43 21:37 1.2 81 SW 20 1017.6 10.5 50 ENE 13 1014.9 29 Mo -0.3 15.0 0 SW 43 23:30 5.4 78 SW 17 1018.7 14.1 39 NNE 24 1017.2 30 Tu 0.5 18.0 0 WSW 56 14:25 9.0 58 W 19 1013.3 14.8 46 W 35 1010.7	25	Th	0.4	12.1	0			NNW	52	07:57	4.5	85		NNW	28	1017.2	11.4	51		W	22	1014.0	
28 Su -3.3 12.8 1.0 SW 43 21:37 1.2 81 SW 20 1017.6 10.5 50 ENE 13 1014.9 29 Mo -0.3 15.0 0 SW 43 23:30 5.4 78 SW 17 1018.7 14.1 39 NNE 24 1017.2 30 Tu 0.5 18.0 0 WSW 56 14:25 9.0 58 W 19 1013.3 14.8 46 W 35 1010.7	26	Fr	0.4	10.6	0			WSW	52	01:25	2.3	88		WSW	26	1013.7	9.4	52		WSW	20	1014.0	
29 Mo -0.3 15.0 0 SW 43 23:30 5.4 78 SW 17 1018.7 14.1 39 NNE 24 1017.2 30 Tu 0.5 18.0 0 WSW 56 14:25 9.0 58 W 19 1013.3 14.8 46 W 35 1010.7	27	Sa	1.4	9.9	0			SW	67	14:12	5.3	93		WSW	24	1007.1	5.0	100		SW	44	1008.5	
30 Tu 0.5 18.0 0 WSW 56 14:25 9.0 58 W 19 1013.3 14.8 46 W 35 1010.7	28	Su	-3.3	12.8	1.0			SW	43	21:37	1.2	81		SW	20	1017.6	10.5	50		ENE	13	1014.9	
	29	Мо	-0.3	15.0	0			SW	43	23:30	5.4	78		SW	17	1018.7	14.1	39		NNE	24	1017.2	
31 We 2.6 13.7 0 SSE 43 15:46 4.8 66 SW 15 1017.9 11.3 44 ENE 19 1018.3	30	Tu	0.5	18.0	0			WSW	56	14:25	9.0	58		W	19	1013.3	14.8	46		W	35	1010.7	
	31	We	-2.6	13.7	0			SSE	43	15:46	4.8	66		SW	15	1017.9	11.3	44		ENE	19	1018.3	

Appendix C: Weather details for survey period, October 2018.