# Tasmanian Inland Fishing Code 2022-23 The essential pocket guide







Inland Fisheries Service





# An unserviced lifejacket could be putting you and your family at risk.




Do you know if your lifejacket is automatic or manual?



Do those on board know how they work?

Have a great day on the water and come home safely.





mast.tas.gov.au

# Go trout fishing to win More than \$100,000 to be won!\* Tasmanian Tagged Trout Promotion 2022-23 Angling Season

Fifty tagged brown trout will be released into lakes around Tasmania for the 2022-23 season.
Each tag is worth \$2,000\* to the angler that returns the fish to the Inland Fisheries Service.

#### The tags are orange and have unique identifying details.

Fish caught from the 2021-22 Tasmanian Tagged Trout Promotion can also be claimed.

For more information and full \*Terms and Conditions,

go to www.ifs.tas.gov.au

The waters and number of tagged trout released are:

Designated water	Number of tagged trout released
Arthurs Lake	5
Briseis Mine Hole	2
Bronte Lagoon	2
Craigbourne Dam	2
Curries River Reservoir	2
Huntsman Lake	2
Lake Burbury	5
Lake Leake	3
Lake Mackintosh	5
Lake Parangana	2
Lake Pedder	5
Lake Rosebery	5
Lake Rowallan	2
River Derwent	3
yingina / Great Lake	5

# IMPORTANT BIOSECURITY INFORMATION

When visiting or returing to Tasmania, or moving between fishing locations within Tasmania, remember to...

# **CHECK, CLEAN, DISINFECT & DRY**

...your fishing gear



By thoroughly cleaning your fishing gear you can help prevent the introduction and spread of aquatic biosecurity threats, like didymo.

Remembering to Check, Clean, Disinfect and Dry your gear is also an important step towards meeting your General Biosecurity Duty (GBD) obligations.





Find out more on the website www.nre.tas.gov.au/biosecurity



BIOSECURITY TASMANIA Department of Natural Resources and Environment Tasmania

#### **Minister's Message**

I am thrilled to be writing to you as the Minister responsible for inland fisheries.

I understand that the outlook for the upcoming 2022-23 angling season looks promising following another summer of *La Nina* weather patterns.



Again, lake levels in the eastern half of the state improved significantly through last season and river fisheries along the north and east coasts and midlands also benefitted from the increased flows and cooler conditions.

These improved conditions set the scene for a great season ahead and I am confident that Tasmanians will continue to take advantage of all that our inland waters have to offer, spending more time exploring new spots, holidaying here in Tasmania and maybe even targeting a tagged trout.

The Tasmanian Tagged Trout Promotion has again been a great success story, with seven lucky anglers claiming \$2,000 for a fish they caught. This promotion will continue in the 2022-23 season with a further fifty fish to be released.

I'd like to thank you for buying a licence and supporting our important inland fisheries. The licence fees that you pay help fund anglers' access, compliance and stocking programs and other vital services for anglers.

To keep up to date with the latest information from the IFS, I would encourage you to download the new Infish App 2.0 or visit the website at www.ifs.tas.gov.au

Good luck...

# Contents

Season dates
Regulation changes
Report illegal fishing
Licence information
Recreational species
Rules and regulations
River and lake fishery rules
River and lake fishery rules exceptions 27 - 34
Boating information
Angling safety
Inland Fisheries Officers
Protecting the fishery and the environment
Accessing waters across private land40
Anglers Alliance Tasmania
Trout Guides
Disclaimer

### **Contacts, Inland Fisheries Service (IFS)**

Head Office
17 Back River Rd, New Norfolk, Tasmania 7140
PO Box 575, New Norfolk, Tasmania 7140
Phone
Emailinfish@ifs.tas.gov.au
Website
Manager (Compliance)
,

COVER: *Mayfly Hunter* by Trevor Hawkins. The third of five artworks commissioned for the cover of the *Tasmanian Inland Fishing Code* 

#### Other contacts

Anglers Alliance Tasmaniawww.anglersalliance.org.au
Biosecurity Tasmania
Bureau of Meteorology www.bom.gov.au
BushWatch (Tas Police)
Devil facial tumour disease 0497 338 457
Emergency (fire, police, ambulance)
Emergency Animal Disease Watch Hotline 1800 675 888
Hydro Tasmania (lake levels) www.hydro.com.au
Hydro Tasmania
Invasive species hotline 1300 369 688
Marine and Safety Tasmania (MAST) 1300 135 513
Orphaned or injured wildlife
Parks and Wildlife Service (PWS) 1300 827 727
PWS Great Western Tiers Field Centre
Report littering
Salmon Ponds Restaurant
Service Tasmania
Tasmanian Boating Weather 1900 969 940
Tasmanian Forecasts
Trout Guides and Lodges Tasmania

### Season dates

Saturday 6/8/22	Opening of most waters
Saturday 1/10/22	Opening of designated rainbow
	trout waters
Saturday 3/12/22	Opening of Canal Bay,
	yingina / Great Lake
Sunday 2/4/23	Closure of Canal Bay,
	yingina / Great Lake
Sunday 30/4/23	Closure of most waters
Sat 20 and Sun 21/5/23	Trout Weekend, Liawenee
Sunday 28/5/23	Closure of
	• designated rainbow trout waters.

- extended season waters of;
  - lakes Mackintosh and Rosebery; and
  - the lower section of Brumbys Creek, Macquarie, Meander and South Esk rivers.

# **Regulation changes**

There are no changes to regulations.

# **Report illegal fishing**

If you suspect or see illegal fishing, report it on 1300 INFISH (1300 463 474) or 0438 338 530, Manager (Compliance) as soon as possible. Let us know:

- the location, date and time of activity;
- description of activity and people involved;
- car/boat registrations; and
- equipment being used.

You may remain anonymous and all information is confidential.

# **Licence information**

#### When and where you need an angling licence

Each person must have a current angling licence to fish with a rod, reel and line at any inland water in Tasmania. This includes farm dams on private property.

Most inland waters have an angling (or 'open') season. You can only fish that water during the open season that applies to it. Open season dates are on page 8 and 22-34 of this booklet. You do not need an angling licence to fish:

- at a registered private fishery.
- for indigenous fish (including bream) in the specified indigenous fish waters listed in the *Inland Fisheries Regulations 2019.*
- with a single rod at an open inland water if the person is under 14 years old.

You must have a separate licence for whitebait fishing.

#### No fee for junior angling licences

The Tasmanian Government is continuing to make junior angling licences free for the next three years. Children from 14, up to, and including, 17 years of age can fish Tasmania's inland lakes and waterways with a free angling licence available online and through agents.

This commitment runs until the end of the 2024-25 season.

Junior anglers under 14 years of age do not require an angling licence.

#### Licence type and cost

Page 12 shows the angling licence types and costs for the 2022-23 licence period, which runs from 1/8/22 to 31/7/23.

Full-season adult angling licences are discounted for:

- Department of Human Services (DHS) or Department of Veterans' Affairs (DVA) Pensioner Concession Card holders.
- Seniors Card holders issued by states and territories.

You must show your Seniors Card or Pensioner Concession Card when you buy your licence.

Please note that a Health Care Card does not qualify a person as eligible for a Pensioner licence.

#### Buying or renewing a licence

You can buy or renew an angling licence online at www.ifs.tas.gov.au

Licences are also available at all Service Tasmania shops, on board the Spirit of Tasmania ships and many tackle, outdoor and sports stores throughout Tasmania.

#### Angling licence conditions

When you go fishing, you must comply with the *Inland Fisheries Act* 1995, *Inland Fisheries Regulations 2019*, and subsequent Orders.

We summarise these rules and regulations in this Tasmanian Inland Fishing Code. You can view complete versions of the legislation at www.legislation.tas.gov.au

Angling licence type	Cost \$
One Junior (14-17 yrs) full season	No fee
One Person 48 hours	25.00
One Person 7 days	40.50
One Person 28 days	63.50
One Pensioner full season	44.00
One Senior full season	63.50
One Adult full season	79.50
5 Season Licence - One Pensioner   Rod	220.00
5 Season Licence - One Pensioner 2 Rod	260.50
5 Season Licence - One Senior I Rod	317.50
5 Season Licence - One Senior 2 Rod	358.00
5 Season Licence - One Adult I Rod	399.00
5 Season Licence - One Adult 2 Rod	480.50
Same Person 2nd Rod (Pens/Sen)	8.00
Same Person 2nd Rod (Adult)	17.00
Replacement licence	3.20

# **Recreational species**

The recreational fishing regulations focus on the following species:

- Salmonids (introduced)
  - brown trout (Salmo trutta)
  - rainbow trout (Oncorhynchus mykiss)
  - brook trout (Salvelinus fontinalis)
  - Atlantic salmon (Salmo salar)
- Native (indigenous)
  - black bream (Acanthopagrus butcheri)
  - river blackfish (Gadopsis marmoratus)
  - short finned eel (Anguilla australis)
  - long finned eel (Anguilla reinhardtii)

Separate regulations apply to the recreational whitebait fishery, which covers several species of small native fish.

#### Whitebait fishing licence

The run of whitebait occurs throughout the State between spring and early summer. The runs consist of small transparent fish migrating from the sea into rivers and streams. Several species are involved in this phenomenon and most are similar in appearance.

To fish for whitebait you need a separate whitebait licence.

Whitebait licences are available online at www.ifs.tas.gov.au and from Service Tasmania shops, selected tackle, outdoor, and sports stores.

In 2022, the Duck River (except 50 metres above and below the weir), Great Forester River, Henty River, Huon River, Inglis River,

Mersey River, Montagu River, Pieman River, River Derwent, River Forth, kanamaluka / River Tamar including Trevallyn Tailrace and the Rubicon River (except 50 metres above and below the weir) are open to whitebait fishing from 1 October 2022 to 1 November 2022.

All other waters are closed to whitebait fishing. Significant penalties apply for fishing in closed waters.

There is a daily catch limit of 2 kg and total catch limit of 10 kg for the season.

Whitebait nets cannot have a circumference of greater than 120 cm and must not be used with any devices capable of diverting fish into the net or stopping their escape.

It is an offence to sell or buy whitebait. It is an offence to possess whitebait without a whitebait licence.

A whitebait licence costs \$34.00

## **Rules and regulations**

Angling rules and regulations, including seasons, dates and times, bag and size limits, and angling methods apply to all Tasmanian inland waters. These can change from water to water.

We summarise these rules and regulations in this Tasmanian Inland Fishing Code. You can view complete versions of the legislation at www.legislation.tas.gov.au

A database of inland waters and their regulations is available at www.ifs.tas.gov.au or by downloading the Infish App 2.0.

#### Bag and size limits

The bag limit is the number of fish you can keep at a water in any one day. The size limit is how big, or small, the fish must be for you to be allowed to keep it.

Any fish in your possession at a water counts towards the limit for that water.

#### Bag limits for salmonids

- Atlantic salmon: a daily bag limit of five (5) fish.
- Brook trout: a daily bag limit of two (2) fish.
- Brown and rainbow trout: the daily bag limit can change from water to water; see pages 22-34.

#### Bag and size limits for native fish in inland waters

- Black bream: a daily bag limit of 10 fish with a minimum length of 250 mm.
- Eels: a daily bag limit of 12 fish and a possession limit of 24 fish with a minimum length of 300 mm.
- River blackfish: a daily bag limit of 12 fish with a minimum length of 220 mm.
- Estuary perch: PROTECTED. Any estuary perch caught must be released immediately. Penalties apply for taking protected fish.

#### Bag and size limits for pest fish in inland waters

• Redfin perch and tench: there is no bag, possession, or size limits.

#### **Measuring fish**

Measure fish, other than black bream, from the tip of the snout to the fork of the tail.

Measure black bream from the tip of the snout to the end of the tail.

You should measure fish as soon as you catch them and immediately return them to the water if undersized or exceeding the upper size limit.

#### **Closed waters**

Waters always closed to fishing include:

- All waters flowing into Lake Crescent excluding that section of the canal connecting lakes Crescent and Sorell below Interlaken Road (C527).
- All waters flowing into Talbots Lagoon.
- Brushy Rivulet, flowing into Brushy Lagoon.
- Craigbourne Dam, from the dam wall and associated infrastructure.
- Curries River Reservoir, within a 400 m radius of the dam intake structure.
- Dogs Head Creek, Silver Plains Creek and Mountain Creek flowing into Lake Sorell and for a radius of 50 m below where that water flows into Lake Sorell.
- Lake Fenton and its tributaries.
- Waters flowing into Arthurs Lake, Dee Lagoon, yingina / Great Lake and Lake Leake and for a radius of 50 m below where that water flows into Arthurs Lake, Dee Lagoon, yingina /Great Lake and Lake Leake.
- Penstock Lagoon Numbers 1 and 2 canals above two white posts on opposite banks of those canals.

- McPartlans Canal between lakes Gordon and Pedder.
- Within 100 m of a fish trap maintained by the IFS.

#### Waters reserved for anglers with a disability

Risdon Brook Reservoir and the Plenty River adjacent to the Salmon Ponds are reserved for anglers with eligible disabilities for the purpose of the Transport Access Scheme.

#### Junior Angling Development Fisheries

Junior Angling Development Fisheries are waters reserved for junior anglers.

Only people under 18 can fish at Junior Angling Development Fisheries.

The following rules apply:

- a daily bag limit of two (2) fish
- a minimum size limit of 300 mm
- only one (1) fish over 500 mm
- open to all fishing methods
- a season of 6/8/22 30/4/23

The following waters are regulated as Junior Angling Development fisheries:

- Bushy Park Estate Dam
- Frombergs Dam
- Hiscutt Park Pond
- Lake Waverley
- Taylors Dam

#### Inland waters and seaward limits

The 'seaward limit' is the boundary between marine and inland waters. The Inland Fisheries Service has jurisdiction over fish and fisheries in all inland waters in Tasmania. This means all waters on the inland side of the seaward limit. Seaward limits are marked by ADG 94 map coordinates and are defined in the *Inland Fisheries (Seaward Limits) Order 2004.* Some of the common seaward limits are:

- Arthur River The mouth of that river at grid reference 303452E 5452424N.
- Great Forester River the point where that river enters Anderson Bay delineated by a straight line between grid references 537659E 5461043N and 537000E 5460780N.
- Huon River delineated by a straight line between grid references 498484E 5224284N and 500623E 5224284N next to the southern extremity of Castle Forbes Bay.
- River Leven the downstream side of the bridge carrying the National Hwy I across that river at grid reference 428952E 5442853N.
- Mersey River a straight line across that river between grid references 448089E 5435279N and 448507E 5436286N (intersection of the B19 Road and Tarleton Road on the western shore to the boat ramp on the eastern shore).
- Scamander River the downstream side of the bridge carrying the A3 road across that river at grid reference 605469E 5409338N.

- Swan River delineated by a straight line between grid references 592571E 5341270N and 592532E 5341134N, near where it enters King Bay.
- Kanamaluka / RiverTamar a straight line across that river between grid references 508939E 5416893N and 509631E 5416893N (extending from Haystack Point).
- River Derwent a straight line across that river between grid references 523162E 5262466N and 523944E 5262466N

(extending from the eastern extremity of Dogshear Point). Please note that an 'Excepted waters' boundary extends across the River Derwent from Dowsings Point to Store Point. Although this Excepted water is defined as a marine water, you must have an inland fisheries licence to take trout upstream of this boundary.

#### Rods and lines

Legal angling methods are fishing with a rod and line using either bait, artificial lure or fly.

There are inland waters where only one or two of the legal angling methods are allowed. Please see the River and Lake Fishery exceptions on pages 27-34.

Only one rod and line is allowed per person – unless that person is licensed to fish with two rods at the same time (except for lakes Mackenzie and Augusta, which are restricted to one handheld rod and line when bait fishing).

Anyone may use two rods at the same time fishing for indigenous fish (including bream) in the specified indigenous fish waters listed in the *Inland Fisheries Regulations 2019*.

A single line must have no more than:

- two lures; or
- one lure and one bait; or
- two baits; or three artificial flies.

You must always be within eight metres of your set rod and able to see it.

It is illegal to look after another person's rod and line at any time, even if you have a current licence.

### Use of a landing net

You may use a landing net to land a fish hooked on a rod and line. The landing net must have:

- a handle length of less than two metres.
- an opening of not more than one metre in diameter.

#### **Bait fishing**

Bait fishing includes natural, artificial or manufactured baits (for example 'Powerbait') or similar.

It is an offence to use or possess bait in waters reserved for artificial lure or fly fishing, National Parks and the Tasmanian Wilderness World Heritage Area (TWWHA) (except lakes Mackenzie and Augusta where a single, handheld rod is allowed).

It is an offence to use frogs, freshwater crayfish or ground bait (berley) at any inland water. You may not use fish or fish products as bait in any inland waters other than those sections of rivers subject to tidal movement.

#### **Collecting bait**

You may use a seine net to catch live bait, other than whitebait, in those sections of rivers subject to tidal movement from 30/7/22 to 30/4/23. The seine net must:

- not be more than six metres long and one metre deep
- have a mesh size between 12 and 30 mm.

#### Strike indicators

Only a purpose-built strike indicator can be used to warn of movement in the rod or line while set rod fishing.

Plants such as willow, a noxious weed, should not be used, as it can propagate. Bottles, jars, cans or similar objects made of plastic, glass, aluminium or any other metal are not permitted.

#### Illegal equipment

Includes:

- Use or possession of nets other than a whitebait, seine or landing net.
- Unattended set rods or deadlines.
- Use of spears or firearms.
- Use of electrical, electronic, sonic or ultrasonic devices capable of influencing fish movement.

Illegal activities not only affect fish populations but can also affect other wildlife.

We encourage you to please report any suspected cases of illegal activity to **1300 INFISH** as soon as possible.

# **River and Lake Fishery rules**

#### **River fisheries rules**

- a daily bag limit of five (5) fish.
- a minimum size limit of 220 mm.
- open to all fishing methods.
- a season of 6/8/22 30/4/23.

Unless listed in the table on pages 27-34.

#### Lake fisheries rules

- a daily bag limit of 12 fish.
- a minimum size limit of 300 mm.
- open to all fishing methods.
- a season of 6/8/22 30/4/23.

Unless listed in the table on pages 27-34.

Examples: Arthurs Lake, Lake Echo, Laughing Jack Lagoon, Pine Tier Lagoon, Wayatinah Lagoon.

#### **Remember:**

- A daily bag limit of five (5) fish applies to Atlantic salmon.
- A daily bag limit of two (2) fish applies to brook trout.

Even if the total bag limit for the water you are fishing is 12, it can only include five (5) Atlantic salmon and two (2) brook trout.

# GET A GUIDE AND GET INTO TROUT FISHING

Our accredited trout guides, lodges and private fisheries are here to help you have an unforgettable trout fishing experience in Tasmania.

troutguidestasmania.com.au

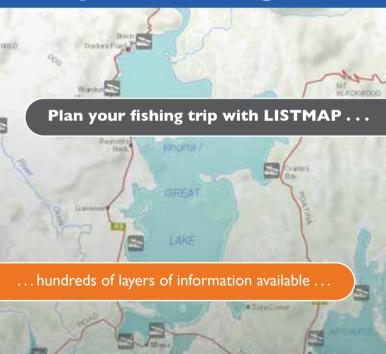
For more information visit http://www.discovertasmania.com.au/fly-fishing







# maps.thelist.tas.gov.au



#### ... bookmark your favourite fishing sites ...

... markup locations and save for future trips ...

#### . . . and do all this for FREE!

# **Land** Tasmania

For all your paper and digital mapping needs, visit:

www.tasmap.tas.gov.au

# 🛛 FlyLife

# FISHERY RATINGS FLY FISHING INSIGHTS ACCESS INFO SEASONALITY FLIES

# one life so much water now you can explore it all

rainbow trout

1

4.5


RATING



Rate this fly fishery...







brown trout

flylife.com.au/locations

# **River and Lake Fishery Exceptions**

KEY: Fishing method: A-Artificial lure, B - Bait, F - Fly

Water	Open season	Fishing method	Size limit (mm)	Bag limit
Argent Dam	6/8/22 - 30/4/23	A F	300	12
Big Lagoon (Bruny Island)	6/8/22 - 30/4/23	ABF	300 (only 2 over 500)	5
Big Waterhouse Lake	6/8/22 - 30/4/23	ABF	300 (only 2 over 500)	5
Blackmans Lagoon	6/8/22 - 30/4/23	ABF	300 (only 2 over 500)	5
Bradys Lake	6/8/22 - 30/4/23	ABF	300 (only 2 over 500)	5
Bradys Lake – "whitewater" between the control gates on the Lyell Highway to Bradys Lake	6/8/22 - 30/4/23	A F	300 (only 2 over 500)	5
Briseis Hole	6/8/22 - 30/4/23	ABF	300 (only 2 over 500)	5
Bronte Canal	6/8/22 - 30/4/23	A F	220	5
Bronte Lagoon	6/8/22 - 30/4/23	A F	300	12
Bruisers Lagoon	6/8/22 - 30/4/23	F	400 (only 1 over 500)	2
Brumbys Creek - upstream from Weir I	6/8/22 - 30/4/23	A F	220	5
Brumbys Creek - downstream from Weir I to the junction with the Macquarie River	6/8/22 - 28/5/23	ABF	220	5
Brushy Lagoon	All year From Ihr before sunrise to 3hrs after sunset	ABF	300 (only 2 over 500)	5
Calverts Lagoon	6/8/22 - 30/4/23	F	300	12
Camden Dam	6/8/22 - 30/4/23 From Ihr before sunrise to 3hrs after sunset	ABF	300 (only 2 over 500)	5
Camerons Lagoon	6/8/22 - 30/4/23	ABF	400 (only I over 500)	2

Water	Open season	Fishing method	Size limit (mm)	Bag limit
Craigbourne Dam	All year From 1hr before sunrise to 3hrs after sunset	ABF	300 (only 2 over 500)	5
Curries River Reservoir	6/8/22 - 30/4/23 From 1hr before sunrise to 3hrs after sunset	ABF	300 (only 2 over 500)	5
Dee Lagoon	1/10/22 - 28/5/23	A F	300 (only 2 over 500)	5
Edgar Pond	6/8/22 - 30/4/23	ΑF	300	12
Four Springs Lake	6/8/22 - 30/4/23 From 1hr before sunrise to 3hrs after sunset	ABF	300 (only 2 over 500)	5
yingina / Great Lake – except Canal Bay and Tods Corner	All year	ABF	300 brown trout/400 rainbow trout	12 (only 3 rainbow trout)
yingina / Great Lake – Canal Bay enclosed by grid ref. 476050 E 5362584N & 475072E 5361781N	3/12/22 - 2/4/23	A F	300 brown trout/400 rainbow trout	12 (only 3 rainbow trout)
yingina / Great Lake – Tods Corner enclosed by grid ref. 481761E 5354650N & 481847E 5356012N	All year	A F	300 brown trout/400 rainbow trout	12 (only 3 rainbow trout)
Guide Reservoir	6/8/22 - 30/4/23	ABF	300 (only 2 over 500)	5
Gunns Lake	6/8/22 - 30/4/23	ABF	300 (only 2 over 500)	5
Huntsman Lake	All year From Thr before sunrise to 3hrs after sunset	ABF	220	20
Huon River, downstream of the Huonville Bridge	All year	ABF	220	5
Lake Barrington	All year	ABF	300 (only 2 over 500)	5

Water	Open season	Fishing method	Size limit (mm)	Bag limit
Lake Binney	6/8/22 - 30/4/23	ABF	300 (only 2 over 500)	5
Lake Burbury	All year	ABF	220	20
Lake Crescent	6/8/22 - 30/4/23 From 1hr before sunrise to 3hrs after sunset	A F	400 (only I over 500)	2
Lake Dobson	6/8/22 - 30/4/23	ΑF	300	12
Lake Dulverton	6/8/22 - 30/4/23	ABF	300 (only 2 over 500)	5
Lake Duncan	6/8/22 - 30/4/23	ABF	300 (only 2 over 500)	5
Lake Gordon	6/8/22 - 30/4/23	ΑF	220	20
Lake Isandula	6/8/22 - 30/4/23	ABF	300 (only 2 over 500)	5
Lake Kara	6/8/22 - 30/4/23	ABF	300 (only 2 over 500)	5
Lake King William	All year	ABF	220	20
Lake Leake	6/8/22 - 30/4/23	A F	300 (only 2 over 500)	5
Lake Lynch	6/8/22 - 30/4/23	ABF	300 (only 2 over 500)	5
Lake Mackintosh	6/8/22 - 28/5/23	ABF	300	12
Lake Pedder	All year	ΑF	220	20
Lake Plimsoll	6/8/22 - 30/4/23	ABF	300	2
Lake Rolleston	6/8/22 - 30/4/23	ABF	300	2
Lake Rosebery	6/8/22 - 28/5/23	ABF	300	12
Lake Rowallan	1/10/22 - 28/5/23	ABF	300	12
Lake Selina	6/8/22 - 30/4/23	ABF	300	2
Lake Skinner	1/10/22 - 28/5/23	A F	300 (only 2 over 500)	5
Lake Sorell	6/8/22 - 30/4/23	A F	300	12
Lake St Clair	6/8/22 - 30/4/23	A F	300	12
Lamberts Dam	6/8/22 - 30/4/23	ABF	300 (only 2 over 500)	5

Water	Open season	Fishing method	Size limit (mm)	Bag limit
Lauriston Reservoir	6/8/22 - 30/4/23	ABF	300 (only 2 over 500)	5
Little Lake	6/8/22 - 30/4/23	ABF	300 (only 2 over 500)	5
Little Pine Lagoon	6/8/22 - 30/4/23	F	300 (only 2 over 500)	5
Little Pine Lagoon outlet canal	6/8/22 - 30/4/23	F	220	5
Little Waterhouse Lake	6/8/22 - 30/4/23	ABF	300 (only 2 over 500)	5
Macquarie River - downstream from its junction with Brumbys Creek to the South Esk River	6/8/22 - 28/5/23	A B F	220	5
Meadowbank Lake	All year	ABF	300 (only 2 over 500)	5
Meander River - downstream from the bridge on Selbourne Road to the South Esk River	6/8/22 - 28/5/23	A B F	220	5
Mersey River, upstream of Lake Rowallan to TWWHA boundary at 432004E 5368027N	1/10/22 - 28/5/23	A B F	220	5
Mersey River, upstream of TWWHA boundary at 432004E 5368027N	1/10/22 - 28/5/23	A F	220	5
Montpeelyata Canal	6/8/22 - 30/4/23	A F	220	5
National Parks - all rivers (except the upper Mersey and Weld (south) rivers)	6/8/22 - 30/4/23	A F	220	5
kanamaluka / River Tamar, downstream of the South Esk River (A7) and North Esk River (A8) road bridges	All year	ABF	220	5

Water	Open season	Fishing method	Size limit (mm)	Bag limit
Penstock Lagoon	6/8/22 - 30/4/23	F	400 (only I over 500)	2
Pet Reservoir	6/8/22 - 30/4/23	ABF	300 (only 2 over 500)	5
Pioneer Lake	All year	ABF	300 (only 2 over 500)	5
Plenty River, next to the Salmon Ponds, reserved for anglers with eligible disabilities	6/8/22 - 30/4/23	A B F	220	I
Risdon Brook Reservoir, reserved for anglers with eligible disabilities	6/8/22 - 30/4/23	A F	300 (only 2 over 500)	5
River Derwent, downstream of the New Norfolk Bridge	All year	ABF	220	5
River Leven, downstream of Whisky Creek	All year	ABF	220	5
River Leven, upstream of the Loongana Road Bridge	1/10/22 - 28/5/23	ABF	220	5
Rossarden Dam	6/8/22 - 30/4/23	ABF	300 (only 2 over 500)	5
Rostrevor Reservoir	6/8/22 - 30/4/23	ABF	300 (only 2 over 500)	5
Shannon Lagoon	6/8/22 - 30/4/23	ABF	300 (only 2 over 500)	5
South Esk River - downstream from the bridge on Storys Creek Road at Avoca to Beams Hollow upstream of Lake Trevallyn, delineated by a straight line between grid reference 506358E 5406426N and 506467E 5406414N	6/8/22 - 28/5/23	ABF	220	5

Water	Open season	Fishing method	Size limit (mm)	Bag limit
South Riana Dam	6/8/22 - 30/4/23 From 1hr before sunrise to 3hrs after sunset	ABF	300 (only 2 over 500)	5
St Clair Lagoon	6/8/22 - 30/4/23	A F	300 (only 2 over 500)	5
Talbots Lagoon	6/8/22 - 30/4/23 From 1hr before sunrise to 3hrs after sunset	ABF	300 (only 2 over 500)	5
Tooms Lake	6/8/22 - 30/4/23	ABF	300 (only 2 over 500)	5
Tungatinah Lagoon	6/8/22 - 30/4/23	ABF	300 (only 2 over 500)	5
TWWHA - all rivers except the upper Mersey River and the Weld River- South upstream of grid reference 473359E 5238592N	6/8/22 - 30/4/23	A F	220	5
Weld River – North, upstream of Harridge Falls at grid reference 575755E 5443425N	1/10/22 - 28/5/23	A B F	220	5
Weld River – South, upstream of grid reference 473359E 5238592N	1/10/22 - 28/5/23	A F	220	5
Weld River – South, upstream of the confluence of the Huon River at grid reference 481046E 5232961N	1/10/22 - 28/5/23	ABF	220	5
Woods Lake	6/8/22 - 30/4/23	ABF	300 (only 2 over 500)	5
Woodwards Canal	6/8/22 - 30/4/23	A F	220	5

#### Western Lakes

The Western Lakes is defined as the Central Plateau Conservation Area west of the A5 Lakes Road and the Walls of Jerusalem National Park.

		J = = = = = = = = = = = = = = = = = = =		-
Water	Open season	Fishing method	Size limit (mm)	Bag limit
Western Lakes - all <b>lakes</b> (except the Nineteen Lagoons area, Clarence Lagoon and lakes Junction, McKenzie, Meston and Youd).	6/8/22 - 30/4/23	A F	300 (only 2 over 500)	5
Western Lakes - all <b>rivers</b> (except the upper Mersey River)	6/8/22 - 30/4/23	A F	220	5
Upper Mersey River and tributaries (upstream of TWWHA boundary at 432004E 5368027N)	1/10/22 - 28/5/23	A F	220	5
Clarence Lagoon	6/8/22 - 30/4/23	ΑF	300	2
Junction Lake	1/10/22 - 28/5/23	A F	300 (only 2 over 500)	5
Lake Mackenzie	6/8/22 - 30/4/23	A B F Bait fishing I handheld rod only	300 (only 2 over 500)	5
Lake Meston	1/10/22 - 28/5/23	A F	300 (only 2 over 500)	5
Lake Youd	1/10/22 - 28/5/23	A F	300 (only 2 over 500)	5

	II Lakes – Nilleteel			
Water	Open season	Fishing method	Size limit (mm)	Bag limit
Carter Lakes	6/8/22 - 30/4/23	ΑF	420	2
Double Lagoon	6/8/22 - 30/4/23	ΑF	420	2
East Rocky Lagoon	6/8/22 - 30/4/23	F	n/a	0
Emma Tarns	6/8/22 - 30/4/23	ΑF	420	2
First Lagoon	6/8/22 - 30/4/23	A F	500	I
Howes Lagoon Bay	6/8/22 - 30/4/23	F	420	2
Lake Ada (including Ada Lagoon)	6/8/22 - 30/4/23	A F	300 (only 2 over 500)	5
Lake Agnes	6/8/22 - 30/4/23	ΑF	420	2
Lake Augusta	6/8/22 - 30/4/23	A B F Bait fishing I handheld rod only	300 (only 2 over 500)	5
Lake Baillie	6/8/22 - 30/4/23	ΑF	420	2
Lake Botsford	6/8/22 - 30/4/23	ΑF	500	
Lake Chipman	6/8/22 - 30/4/23	ΑF	420	2
Lake Dudley	6/8/22 - 30/4/23	ΑF	500	1
Lake Flora	6/8/22 - 30/4/23	ΑF	420	2
Lake Kay	6/8/22 - 30/4/23	F	300 (only 2 over 500)	5
Lake Paget	6/8/22 - 30/4/23	ΑF	420	2
Little Blue Lagoon	6/8/22 - 30/4/23	ΑF	420	2
O'Dells Lake	6/8/22 - 30/4/23	AF	420	2
Rocky Lagoon	6/8/22 - 30/4/23	F	420	2
Sandy Lake	6/8/22 - 30/4/23	ΑF	420	2
Second Lagoon	6/8/22 - 30/4/23	F	420	2
Talinah Lagoon	6/8/22 - 30/4/23	A F	420	2
Third Lagoon	6/8/22 - 30/4/23	A F	420	2
Tin Hut Lake	6/8/22 - 30/4/23	A F	500	I

#### Western Lakes – Nineteen Lagoons

# **Boating information**

A boat is a motorised boat or manually propelled vessel such as a kayak, canoe, sit-on-top or float-tube.

# Boating in the Tasmanian Wilderness World Heritage Area (TWWHA)

Motorised boating is only allowed on Pillans and Julian lakes, Double Lagoon, lakes Ada, Augusta, Fergus (electric only), Mackenzie, Pedder, St Clair and the Gordon River.

#### Fishing from a boat

The rules for fishing from a boat include the following:

- You cannot fish from a boat within 100 m of an angler fishing from the shore unless the boat is securely moored.
- You may only fish from a non-motorised boat at Lake Lea and Ada, Shannon, and Talbots lagoons.
- You may not troll from a boat at Penstock and Little Pine lagoons.
- You may take fish from Weir No. 1 and Weir No. 3 on Brumbys Creek from a boat only propelled manually or by an electric motor.
- You may not fish from a boat in East Rocky Lagoon, Guide Reservoir, Howes Lagoon Bay, Lake Botsford, Carter Lakes, Lake Dudley, Pet Reservoir, Rocky Lagoon, above Weir 2 at Brumbys Creek and any tailrace, impoundment or tributary flowing into Weir 1 at Brumbys Creek.
- Only a boat propelled manually or by an electric motor can be used at Curries River Reservoir.

• Canoes and kayaks only are permitted at Camden Dam, South Riana Dam and Talbots Lagoon. At the request of the water manger, there is no motorised boating at these waters.

#### **Responsible boating**

Anglers must:

- Make sure everyone in a vessel under 6 metres is wearing a life jacket whilst underway.
- Have up-to-date safety and emergency equipment.
- Obey speed limits.
- Not obstruct access to a boat ramp.

Anglers should:

- Take care, particularly in shallow water.
- Check their wash and 'if it's white, it's all right if it's brown, slow down'.
- Use an appropriate size boat and low emission motor.
- Avoid using a drogue in shallow weedy areas.
- Check for and remove weed, mud and other debris from your boat and trailer between waters.

#### Boating on Penstock and Little Pine lagoons

To protect the environment, please follow these regulations and recommendations.

Penstock Lagoon:

- Stay within the 5-knot speed limit regulation.
- Use outboard motors only in the designated central corridor.
- Use manual power or boats powered by electric motors outside the central corridor.

• Observe the non-motorised boating zone in Beginners Bay. Little Pine Lagoon:

- Stay within the 5-knot speed limit regulation.
- Use electric motors, row, or paddle north of a line running from the northern end of Bertrams Island to the western shore of the lagoon.

# Angling Safety

Fishing is not dangerous but safety around water is essential. Learn how to swim and practice wader safety. Fish with a friend and supervise junior anglers.

Check for emergency warnings.

Be prepared for the weather. Check the forecast at www.bom.gov.au or phone **1900 955 364**.

Check the lake levels and river flows by heading to;

- Hydro Tasmania at www.hydro.com.au/water
- Department of Natural Resources and Environment Tasmania
   at www.nre.tas.gov.au/water/water-data
- The Bureau of Meteorology at www.bom.gov.au

#### **Inland Fisheries Officers**

Fisheries Officers regularly patrol inland waters throughout Tasmania. Officers check that anglers are complying with the requirements of the *Inland Fisheries Act 1995*. They also collect important information about your catch and angling effort that helps guide fisheries management and planning.

#### Tasmanian Inland Fishing Code • 2022-23

### Protecting the fishery and the environment

We all have a responsibility to help protect the natural environment and the fishery through our actions, attitude and behaviour. Please:

- Respect other anglers and freshwater users.
- When wading, avoid soft sediments, weed beds and fragile plants.
- Do not use motorcycles, 4WD or ATV vehicles in wet, boggy or sensitive ecological areas.
- Do not litter take your rubbish with you.
- Camp in designated camping areas.
- Light fires only in permitted areas. Make sure you completely extinguish all fires.
- Do not fell trees for firewood or destroy vegetation when making camp or collecting wattle grubs.
- Dispose of fish waste responsibly.
- Use toilets where provided. Otherwise, walk 100 m away from any water body, dig a 15 cm hole and bury your waste including the toilet paper.

#### Native fish species

Tasmania has 25 species of native freshwater fish. Twelve of these are wholly protected under the *Threatened Species Protection Act* 1995, including the Australian grayling and 11 species of galaxiid. All species of freshwater crayfish including the giant freshwater crayfish (*Astacopsis gouldi*) are protected and fishing is prohibited. Significant penalties apply for taking threatened or protected species.

Tasmanian Inland Fishing Code • 2022-23

#### **General Biosecurity Duty**

The General Biosecurity Duty (GBD) was introduced in March 2021 through the *Biosecurity Act 2019*. The GBD means all Tasmanian's have 'duty of care' to take all reasonable and practical measures to prevent, eliminate, or minimise biosecurity risks. Biosecurity Tasmania has developed resources to help you understand GBD obligations. There is more information available at: www.nre.tas.gov.au/GBD.

#### Pest fish species

Pest fish have the potential to cause significant environmental harm. Pest fish include European carp (*Cyprinus carpio*), all species of mainland yabby (*Cherax* spp .) and Eastern gambusia (*Gambusia holbrooki*). You cannot have any of these fish in your possession.

Goldfish (*Carassius auratus*), redfin perch (*Perca fluviatilis*) and tench (*Tinca tinca*) are also unwanted introduced pests and it is important to prevent any further spread of these species.

It is an offence to transport and release live fish into any inland water in Tasmania without a permit.

#### Keep out didymo

To help prevent the introduction of the invasive algae didymo, commonly known as rock snot, we ask anglers visiting or returning to Tasmania not to bring used fishing equipment that is damp, wet or contains water into the State.

It takes only a single cell of didymo in a drop of water to transfer

#### Tasmanian Inland Fishing Code • 2022-23

this highly invasive pest. 'Check, Clean, Disinfect and Dry' anything used in freshwater

#### **River Derwent seafood warning**

Before eating fish caught from the River Derwent Estuary, including Browns River, check www.derwentestuary.org.au/fishing-and-seafood-safety/

### Accessing waters across private land

An Angling Licence does not provide right of access to rivers and dams in Tasmania

If in doubt, obtain the landholder's permission and observe all safety warnings and directions.

We have negotiated foot access to some rivers and dams with private landowners.

Anglers using these formal access points should not:

- light fires, ٠
- shoot. ٠

 climb fences. cut timber.

camp, ٠ litter.

٠

- damage trees,
- disturb stock.
- be accompanied by a dog, ٠
- enter paddocks or trample crops, ٠
- leave gates other than as they find them (open or closed), ٠
- ٠ enter poppy crops, which are strictly enforced licensed areas. Anglers may only walk along the perimeter of crops.

### **Anglers Alliance Tasmania**

Anglers Alliance Tasmania (AAT) is the peak body for freshwater anglers. AAT represent the interests of all Tasmanian and visiting licensed anglers.

Anglers should contact AAT with their thoughts and ideas.

Anglers are invited to visit the AAT website at www.anglersalliance.org.au for more information or to view their webcams located at many popular waters.

#### **Trout guides**

The use of an experienced and accredited guide can make the difference between success and failure for the visiting or novice angler. Tasmania offers professional guiding services from one- day fly fishing lessons for beginners through to fully guided expeditions.

Trout Guides and Lodges Tasmania Inc. (TGALT) is the industry body whose members meet certified and audited accreditation standards, including the Tourism Council of Tasmania endorsement. For further information, assistance and bookings refer to www.troutguidestasmania.com.au.

# Disclaimer

This fishing code is not a comprehensive account or precise statement of the law. The legislation covering inland fisheries is contained within the *Inland Fisheries Act 1995* and subordinate legislation, which can be accessed at www.legislation.tas.gov.au.

We make every attempt to ensure the accuracy and reliability of information published in this fishing code, but it should not be relied on as a substitute for formal advice from the originating bodies or Departments.

The Inland Fisheries Service, its employees and other agents of the Crown will not be responsible for any loss, however arising, from the use of, or reliance on this information. The Tasmanian Inland Fishing Code is printed and published electronically on the IFS website at www.ifs.tas.gov.au

# Infish App 2.0

Take a fishing holiday at home with everything in your pocket.



#### **Features**

- Where to fish.
- · How to get there.
- · Latest fish stocking.
- Fishing advice and methods.
- Fishing news.
- Latest weather.
- A link to buy your inland angling licence.
- Anglers Access Program maps.
- The Tasmanian Inland Fishing Code.

#### Free on iOS and Android













# EVERY SPARE PART YOU NEED FOR YOUR BOAT TRAILER, ALL IN ONE PLACE.

Quality parts, spares and accessories for your Dunbier or McKay boat trailer. From winches and rollers, to wheels and tow balls... even full trailer servicing.

# LONG WEEKEND ESCAPES

King Towbars & Trailers: 5 – 9 Florence Street, Moonah (03) 6232 2322 Opening Hours: 8:30am-5pm, Monday - Friday. 8am-12pm, Saturday kingtt.com.au

# **Infish Angler Diary**

# Improve your catch, and help manage YOUR fishery

# The Angler Diary is part of the Infish App 2.0.

Once you login your fishing information is there for you anytime.



#### **Record:**

- The time and place you fished and methods used.
- The size and number of fish caught.
- Photos of your fish.
- The weather conditions.
- Trends and patterns to improve your catch.

#### Free on iOS and Android









# FISHERIES HABITAT Improvement Fund

# PROTECT OUR HERITAGE

The Fund has been established as a public, non-profit Trust to generate money for practical studies and works aimed at improving and restoring habitat for fish and other aquatic life. Contributions are being sought from corporations, government agencies, community organisations and private individuals.

# **RESTORE THE HABITA**

Although the focus of the Fund is on improving freshwater habitats, a key outcome is improved fishing for the angler. The Fund aims to assist in the protection and rehabilitation of many of our inland waters, and to protect Tasmania's world class trout fishery.

# IMPROVE FOR THE FUTURE

Tax deductible donations can be made directly to the Secretary/ Treasurer PO Box 575 New Norfolk 7140, or *www.ifs.tas.gov.*au







# SALMON PONDS

The first Brown and Rainbow Trout in the southern hemisphere were raised here in 1864. They were the base stock of streams and lakes in Australia and New Zealand.

Visitors can view fish breeding in all its stages, from fingerlings to full-grown trout. Anglers with an interest in the heritage of their sport will enjoy the museum featuring the history of angling in Tasmania.

#### Incorporating 'Pancakes by the Ponds'



Pancakes by the Ponds specialise in savoury and sweet, traditional European style crepes. Fully licensed with Tasmanian wines and quality coffee.

Enjoy fine food and refreshments, overlooking the ponds and gardens.

The Salmon Ponds and restaurant are available for special events, weddings, parties, meetings and functions.

\$6.00 concession entry fee for all Full Season Licence holders during the 2022/2023 season

70 Salmon Ponds Road, Plenty. Ph 03 6261 5663 www.salmonponds.com.au



# Safe fishing

- Always check water levels
- Keep out of exclusion zones
- Beware of slippery banks, flash flooding, strong currents and turbulent flows, floating debris and submerged objects
- And safely assume the fish they're telling you about are a lot smaller than they say!

hydro.com.au/things-to-do/fishing