
Tasmanian Inland Fishing Code 2021-22

The essential pocket guide







There are NO second chances

IFSYOUR LFEJACKET

CHECKIT SERVICEIT.

An unserviced lifejacket could be putting you and your family at risk.

Do you know if your lifejacket is automatic or manual?

Do those on board know how they work?

Have a great day on the water and come home safely.





Go trout fishing to win*

50 fish = \$100,000*

Tasmanian Tagged Trout Promotion

2021-22 Angling Season

Fifty tagged brown trout will be released into lakes around Tasmania for the 2021-22 season.

Each tag is worth \$2,000* to the angler that returns the fish to the Inland Fisheries Service (*conditions apply).

The tags are orange and have unique identifying details.

For more information and full Terms and Conditions, go to **www.ifs.tas.gov.au**

The waters and number of tagged trout released are:

Designated water	Number of tagged trout released
Arthurs Lake	5
Briseis Mine Hole	2
Bronte Lagoon	2
Craigbourne Dam	2
Curries River Reservoir	2
Huntsman Lake	2
Lake Burbury	5
Lake Leake	3
Lake Mackintosh	5
Lake Pedder	5
Lake Parangana	2
Lake Rosebery	5
Lake Rowallan	2
River Derwent	3
yingina / Great Lake	5

Message from the Director of Inland Fisheries

The outlook for the 2021-22 angling season is very good following a cooler and wetter La Nina year. Lake Levels in the eastern half of the state improved significantly through last season and should provide excellent fishing. River fisheries along the north and east coasts and midlands have also benefitted from the increased flows and cooler conditions.

Lake Leake, Four Springs Lake, Woods Lake, yingina / Great Lake, Penstock, Little Pine and Bronte lagoons all fished well. Good catches were also reported from the Bradys Chain of lakes which has continued to improve over recent years. The Arthurs Lake fishery provided some great fishing particularly through the first half of last season and will definitely be worth a visit in 2021-22.

It was encouraging to see the increased number of Tasmanians making the most of the good conditions, holidaying, and fishing at home. We expect to be joined by increasing numbers of anglers from the rest of Australia as the recovery from COVID continues.

This year the Inland Fisheries Service has revamped its tagged trout promotion with an increased number of fish across a broader range of waters. The tagged trout promotion was a big hit last season with one of the five fish caught by Fiona Batterham, a member of the Westbury Angling Club, and the lucky winner of a \$10,000 prize.

The Carp Management Program continues to make good progress in the eradication of carp from Lake Sorell. Only three

carp were caught for the season and we don't expect any further temporary closures will be necessary. Water levels will be high at the start of the season although trout numbers remain low. Across the road at Lake Crescent we are planning to undertake fisheries performance assessment including a population estimate to better understand the recovery of this important fishery. If water levels remain high, we expect both fisheries to steadily improve in coming years.

I encourage all anglers to be vigilant with their own personal hygiene and to keep up to date with the latest information from the IFS website (www.ifs.tas.gov.au) and the Tasmanian Government coronavirus website (www.coronavirus.tas.gov.au)

Thank you for buying a licence and supporting our inland fisheries. It helps fund our anglers access, compliance and stocking programs and other vital services for anglers.



Fiona Batterham, who caught the \$10,000 tagged trout from Lake Rowallan



Contents

Season dates8
Regulation changes9
Report illegal fishing
Licence information
Recreational species
Rules and regulations
River and lake fishery rules
River and lake fishery rules exceptions
Boating information
Angling safety
Inland Fisheries Officers
Protecting the fishery and the environment38
Accessing waters across private land40
Anglers Alliance Tasmania
Trout Guides
Disclaimer
Contacts, Inland Fisheries Service (IFS)
Head Office
17 Back River Rd, New Norfolk, Tasmania 7140
PO Box 575, New Norfolk, Tasmania 7140
Phone
Emailinfish@ifs.tas.gov.au
Website www.ifs.tas.gov.au
Manager (Compliance)

COVER: *Tailer* by Trevor Hawkins. The second of five artworks commissioned for the cover of the *Tasmanian Inland Fishing Code*

Other contacts

Anglers Alliance Tasmania
Biosecurity Tasmania(03) 6165 3777
Bureau of Meteorology www.bom.gov.au
BushWatch
Devil facial tumour disease 0497 338 457
Emergency (fire, police, ambulance)
Emergency Animal Disease Watch Hotline 1800 675 888
Hydro Tasmania (lake levels)www.hydro.com.au
Hydro Tasmania
Invasive species hotline
Marine and Safety Tasmania (MAST)
Orphaned or injured wildlife (03) 6165 4305
Parks and Wildlife Service (PWS)
PWS Great Western Tiers Field Centre(03) 6701 2104
Report littering
Salmon Ponds Restaurant
Service Tasmania
Tasmanian Boating Weather
Tasmanian Forecasts
Trout Guides and Lodges Tasmania
www.troutguidestasmania.com.au

Season dates

Saturday 7/8/21 Opening of most waters Saturday 2/10/21 Opening of designated rainbow trout waters Sunday 10/10/21 Gone Fishing Day Saturday 4/12/21 Opening of Canal Bay, yingina / Great Lake Closure of Canal Bay, Sunday 3/4/22 yingina / Great Lake Closure of most waters Sunday 01/5/22 Sat 21 and Sun 22/5/22 Trout Weekend, Liawenee Sunday 29/5/22 Closure of

- designated rainbow trout waters.
- extended season waters of:
 - lakes Mackintosh and Rosebery; and
 - the lower section of Brumbys Creek, Macquarie, Meander and South Esk rivers.

COVID-19

There may be changes to when, where and how you can fish in inland waters due to COVID-19. These changes may occur at short notice.

Keep on top of COVID

- Wash your hands
- Keep your distance (1.5M)
- · Stay home if sick
- Get tested if you have COVID symptoms
- Follow current restrictions

Please keep up to date at www.coronavirus.tas.gov.au or www.ifs.tas.gov.au

Regulation changes

Estuary perch (*Percalates colonorum*) is declared to be a protected fish under the *Inland Fisheries Act* 1995.

Any estuary perch caught must be released immediately. Significant penalties apply for taking protected fish.

Report illegal fishing

If you suspect or see illegal fishing, report it on 1300 INFISH (1300 463 474) or 0438 338 530, Manager (Compliance) as soon as possible. Let us know:

- the location, date and time of activity;
- description of activity and people involved;
- car/boat registrations; and
- equipment being used.

You may remain anonymous and all information is confidential.

Licence information

When and where you need an angling licence

Each person must have a current angling licence to fish with a rod, reel and line at any inland water in Tasmania. This includes farm dams on private property.

Most inland waters have an angling (or 'open') season. You can only fish that water during the open season that applies to it. Open season dates are on page 8 and 22-34 of this booklet.

You do not need an angling licence to fish:

- · at a registered private fishery.
- for indigenous fish (including bream) in the specified indigenous fish waters listed in the *Inland Fisheries Regulations 2019*.
- with a single rod at an open inland water if the person is under 14 years old.

You must have a separate licence for whitebait fishing.

No fee for junior angling licences

The Tasmanian Government is making junior angling licences free for the next four years. Children from 14, up to, and including, 17 years of age can fish Tasmania's inland lakes and waterways with a free angling licence available online and through agents.

This commitment runs until the end of the 2024-25 season.

Junior anglers under 14 years of age do not require an angling licence.

Licence type and cost

Page 13 shows the angling licence types and costs for the 2021-22 licence period, which runs from 1/8/21 to 31/7/22.

Full-season adult angling licences are discounted for:

- Department of Human Services (DHS) or Department of Veterans' Affairs (DVA) Pensioner Concession Card holders.
- Seniors Card holders issued by states and territories.

You must show your Seniors Card or Pensioner Concession Card when you buy your licence.

Please note that a Health Care Card does not qualify a person as eligible for a Pensioner licence.

Buying or renewing a licence

You can buy or renew an angling licence online at www.ifs.tas.gov.au Licences are also available at all Service Tasmania shops, on board the Spirit of Tasmania ships and many tackle, outdoor and sports stores throughout Tasmania.

Angling licence conditions

When you go fishing, you must comply with the *Inland Fisheries Act* 1995, *Inland Fisheries Regulations* 2019, and subsequent Orders.

We summarise these rules and regulations in this Tasmanian Inland Fishing Code. You can view complete versions of the legislation at www.legislation.tas.gov.au

Angling licence type	Cost \$
One Junior (14-17 yrs) full season	No fee
One Person 48 hours	23.00
One Person 7 days	38.50
One Person 28 days	60.00
One Pensioner full season	41.50
One Senior full season	60.00
One Adult full season	75.50
5 Season Licence - One Pensioner Rod	200.00
5 Season Licence - One Pensioner 2 Rod	237.00
5 Season Licence - One Senior I Rod	290.00
5 Season Licence - One Senior 2 Rod	327.00
5 Season Licence - One Adult Rod	360.00
5 Season Licence - One Adult 2 Rod	435.00
Same Person 2nd Rod (Pens/Sen)	7.70
Same Person 2nd Rod (Adult)	15.50
Replacement licence	3.10

Recreational species

The recreational fishing regulations focus on the following species:

- Salmonids (introduced)
 - brown trout (Salmo trutta)
 - rainbow trout (Oncorhynchus mykiss)
 - brook trout (Salvelinus fontinalis)
 - Atlantic salmon (Salmo salar)
- Native (indigenous)
 - black bream (Acanthopagrus butcheri)
 - river blackfish (Gadopsis marmoratus)
 - short finned eel (Anguilla australis)
 - long finned eel (Anguilla reinhardtii)

Separate regulations apply to the recreational whitebait fishery, which covers several species of small native fish.

Whitebait fishing licence

The run of whitebait occurs throughout the State between spring and early summer. The runs consist of small transparent fish migrating from the sea into rivers and streams. Several species are involved in this phenomenon and most are similar in appearance.

To fish for whitebait you need a separate whitebait licence.

Whitebait licences are available online at www.ifs.tas.gov.au and from Service Tasmania shops, selected tackle, outdoor, and sports stores.

In 2021, the rivers Derwent, Forth, Leven and kamanaluka / Tamar, the Black, Brid, Don, Duck, Henty, Huon, Inglis, Little Forester River,

Pieman and Rubicon rivers are open for recreational whitebait fishing from 1 October 2021 to 11 November 2021.

Fishing is not allowed in the Duck or Rubicon rivers 50 metres above and below the water-gauging weir.

All other waters are closed to whitebait fishing. Significant penalties apply for fishing in closed waters.

There is a daily catch limit of 2 kg and total catch limit of 10 kg for the season.

Whitebait nets cannot have a circumference of greater than 120 cm and must not be used with any devices capable of diverting fish into the net or stopping their escape.

It is an offence to sell or buy whitebait. It is an offence to possess whitebait without a whitebait licence.

A whitebait licence costs \$33.00

Rules and regulations

Angling rules and regulations, including seasons, dates and times, bag and size limits, and angling methods apply to all Tasmanian inland waters and can change from water to water.

We summarise these rules and regulations in this Tasmanian Inland Fishing Code. You can view complete versions of the legislation at www.legislation.tas.gov.au

A database of inland waters and their regulations is available at www.ifs.tas.gov.au or by downloading the Infish App.

Bag and size limits

The bag limit is the number of fish you can keep at a water in any one day. The size limit is how big, or small, the fish must be for you to be allowed to keep it.

Any fish in your possession at a water counts towards the limit for that water.

Bag limits for salmonids

- Atlantic salmon: a daily bag limit of five (5) fish.
- Brook trout: a daily bag limit of two (2) fish.
- Brown and rainbow trout: the daily bag limit can change from water to water; see pages 22-34.

Bag and size limits for native fish in inland waters

- Black bream: a daily bag limit of 10 fish with a minimum length of 250 mm.
- Eels: a daily bag limit of 12 fish and a possession limit of 24 fish with a minimum length of 300 mm.
- River blackfish: a daily bag limit of 12 fish with a minimum length of 220 mm.
- Estuary perch: PROTECTED. Any estuary perch caught must be released immediately. Penalties apply for taking protected fish.

Bag and size limits for pest fish in inland waters

• Redfin perch and tench: there is no bag, possession, or size limits.

Measuring fish

Measure fish, other than black bream, from the tip of the snout to the fork of the tail. Measure black bream from the tip of the snout to the end of the tail.

You should measure fish as soon as you catch them and immediately return them to the water if undersized or exceeding the upper size limit.

Closed waters

Waters always closed to fishing include:

- All waters flowing into Lake Crescent excluding that section of the canal connecting lakes Crescent and Sorell below Interlaken Road (C527).
- All waters flowing into Talbots Lagoon.
- Brushy Rivulet, flowing into Brushy Lagoon.
- Craigbourne Dam, from the dam wall and associated infrastructure.
- Curries River Reservoir, within a 400 m radius of the dam intake structure.
- Dogs Head Creek, Silver Plains Creek and Mountain Creek flowing into Lake Sorell and for a radius of 50 m below where that water flows into Lake Sorell.
- Lake Fenton and its tributaries.
- Waters flowing into Arthurs Lake, Dee Lagoon, yingina / Great Lake and Lake Leake and for a radius of 50 m below where that water flows into Arthurs Lake, Dee Lagoon, yingina /Great Lake and Lake Leake.
- Penstock Lagoon Numbers 1 and 2 canals above two white posts on opposite banks of those canals.

- McPartlans Canal between lakes Gordon and Pedder.
- Within 100 m of a fish trap maintained by the IFS.

Special closures

There may be closures at short notice due to COVID-19. Please check www.coronavirus.tas.gov.au or www.ifs.tas.gov.au

Waters reserved for anglers with a disability

Risdon Brook Reservoir and the Plenty River adjacent to the Salmon Ponds are reserved for anglers with eligible disabilities for the purpose of the Transport Access Scheme.

Junior Angling Development Fisheries

Junior Angling Development Fisheries are waters reserved for junior anglers.

Only people under 18 can fish at Junior Angling Development Fisheries.

The following rules apply:

- a daily bag limit of two (2) fish
- a minimum size limit of 300 mm
- only one (1) fish over 500 mm
- open to all fishing methods
- a season of 7/8/21 1/5/22

The following waters are regulated as Junior Angling Development fisheries:

- Bushy Park Estate Dam
- Frombergs Dam
- Hiscutt Park Pond

- Lake Waverley
- Taylors Dam

Inland waters and seaward limits

The 'seaward limit' is the boundary between marine and inland waters. The Inland Fisheries Service has jurisdiction over fish and fisheries in all inland waters in Tasmania. This means all waters on the inland side of the seaward limit. Seaward limits are marked by ADG 94 map coordinates and are defined in the Inland Fisheries (Seaward Limits) Order 2004. Some of the common seaward limits are:

- Arthur River The mouth of that river at grid reference 303452E 5452424N.
- Great Forester River the point where that river enters Anderson Bay delineated by a straight line between grid references 537659E 5461043N and 537000E 5460780N.
- Huon River delineated by a straight line between grid references 498484E 5224284N and 500623E 5224284N next to the southern extremity of Castle Forbes Bay.
- River Leven the downstream side of the bridge carrying the National Hwy I across that river at grid reference 428952E 5442853N.
- Mersey River a straight line across that river between grid references 448089E 5435279N and 448507E 5436286N (intersection of the BI9 Road and Tarleton Road on the western shore to the boat ramp on the eastern shore).
- Scamander River the downstream side of the bridge carrying the A3 road across that river at grid reference 605469E 5409338N.

- Swan River delineated by a straight line between grid references 592571E 5341270N and 592532E 5341134N, near where it enters King Bay.
- Kanamaluka / River Tamar a straight line across that river between grid references 508939E 5416893N and 509631E 5416893N (extending from Haystack Point).
- River Derwent a straight line across that river between grid references 523162E 5262466N and 523944E 5262466N (extending from the eastern extremity of Dogshear Point).

Please note that an 'Excepted waters' boundary extends across the River Derwent from Dowsings Point to Store Point. Although this Excepted water is defined as a marine water, you must have an inland fisheries licence to take trout upstream of this boundary.

Rods and lines

Legal angling methods are fishing with a rod and line using either bait, artificial lure or fly.

There are inland waters where only one or two of the legal angling methods are allowed. Please see the River and Lake Fishery exceptions on pages 27-34.

Only one rod and line is allowed per person – unless that person is licensed to fish with two rods at the same time (except for lakes Mackenzie and Augusta, which are restricted to one handheld rod and line when bait fishing).

Anyone may use two rods at the same time fishing for indigenous fish (including bream) in the specified indigenous fish waters listed in the *Inland Fisheries Regulations* 2019.

A single line must have no more than:

- two lures: or
- one lure and one bait: or
- two baits; or
- · three artificial flies.

You must always be within eight metres of your set rod and able to see it.

It is illegal to look after another person's rod and line at any time, even if you have a current licence.

Use of a landing net

You may use a landing net to land a fish hooked on a rod and line. The landing net must have:

- a handle length of less than two metres.
- an opening of not more than one metre in diameter.

Bait fishing

Bait fishing includes natural, artificial or manufactured baits (for example 'Powerbait') or similar.

It is an offence to use or possess bait in waters reserved for artificial lure or fly fishing, National Parks and the Tasmanian Wilderness World Heritage Area (TWWHA) (except lakes Mackenzie and Augusta where a single, handheld rod is allowed).

It is an offence to use frogs, freshwater crayfish or ground bait (berley) at any inland water. You may not use fish or fish products as bait in any inland waters other than those sections of rivers subject to tidal movement.

Collecting bait

You may use a seine net to catch live bait, other than whitebait, in those sections of rivers subject to tidal movement from 31/7/21 to 1/5/22.

The seine net must:

- not be more than six metres long and one metre deep
- have a mesh size between 12 and 30 mm.

Strike indicators

Only a purpose-built strike indicator can be used to warn of movement in the rod or line while set rod fishing.

Plants such as willow, a noxious weed, should not be used, as it can propagate. Bottles, jars, cans or similar objects made of plastic, glass, aluminium or any other metal are not permitted.

Illegal equipment

Includes:

- Use or possession of nets other than a whitebait, seine or landing net.
- · Unattended set rods or deadlines.
- Use of spears or firearms.
- Use of electrical, electronic, sonic or ultrasonic devices capable of influencing fish movement.

Illegal activities not only affect fish populations but can also affect other wildlife.

We encourage you to please report any suspected cases of illegal activity to **I 300 INFISH** as soon as possible.

River and Lake Fishery rules

River fisheries rules

- a daily bag limit of five (5) fish.
- a minimum size limit of 220 mm.
- open to all fishing methods.
- a season of 7/8/21 1/5/22.

Unless listed in the table on pages 27-34.

Lake fisheries rules

- a minimum size limit of 300 mm.
- a daily bag limit of 12 fish.
- · open to all fishing methods.
- a season of 7/8/21 1/5/22.

Unless listed in the table on pages 27-34.

Examples: Arthurs Lake, Lake Echo, Laughing Jack Lagoon, Pine Tier Lagoon, Wayatinah Lagoon.


Remember:

- A daily bag limit of five (5) fish applies to Atlantic salmon.
- A daily bag limit of two (2) fish applies to brook trout.

Even if the total bag limit for the water you are fishing is 12, it can only include five (5) Atlantic salmon and two (2) brook trout.



NEVER MISS A MOMENT



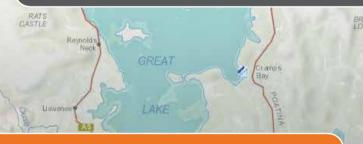
flylife.com.au





maps.thelist.tas.gov.au





...hundreds of layers of information available .



For all your paper and digital mapping needs, visit:

www.tasmap.tas.gov.au



Our accredited trout guides, lodges and private fisheries are here to help you have an unforgettable trout fishing experience in Tasmania.

troutguidestasmania.com.au

For more information visit

http://www.discovertasmania.com.au/fly-fishing



River and Lake Fishery Exceptions

KEY: Fishing method: A-Artificial lure, B - Bait, F - Fly

Water	Open season	Fishing method	Size limit (mm)	Bag limit
Argent Dam	7/8/21 – 1/5/22	ΑF	300	12
Big Lagoon (Bruny Island)	7/8/21 – 1/5/22	ABF	300 (only 2 over 500)	5
Big Waterhouse Lake	7/8/21 – 1/5/22	ABF	300 (only 2 over 500)	5
Blackmans Lagoon	7/8/21 – 1/5/22	ABF	300 (only 2 over 500)	5
Bradys Lake	7/8/21 – 1/5/22	ABF	300 (only 2 over 500)	5
Briseis Hole	7/8/21 – 1/5/22	ABF	300 (only 2 over 500)	5
Bronte Canal	7/8/21 - 1/5/22	ΑF	220	5
Bronte Lagoon	7/8/21 - 1/5/22	ΑF	300	12
Bruisers Lagoon	7/8/21 – 1/5/22	F	400 (only I over 500)	2
Brumbys Creek - upstream from Weir 1	7/8/21 – 1/5/22	ΑF	220	5
Brumbys Creek - downstream from Weir I to the junction with the Macquarie River	7/8/21 – 29/5/22	ABF	220	5
Brushy Lagoon	All year From Thr before sunrise to 3hrs after sunset	ABF	300 (only 2 over 500)	5
Calverts Lagoon	7/8/21 – 1/5/22	F	300	12
Camden Dam	7/8/21 – 1/5/22 From 1hr before sunrise to 3hrs after sunset	ABF	300 (only 2 over 500)	5
Camerons Lagoon	7/8/21 – 1/5/22	ABF	400 (only I over 500)	2

Water	Open season	Fishing method	Size limit (mm)	Bag limit
Craigbourne Dam	All year From Thr before sunrise to 3hrs after sunset	ABF	300 (only 2 over 500)	5
Curries River Reservoir	7/8/21 – 1/5/22 From 1hr before sunrise to 3hrs after sunset	ABF	300 (only 2 over 500)	5
Dee Lagoon	2/10/21 – 29/5/22	ΑF	300 (only 2 over 500)	5
Edgar Pond	7/8/21 – 1/5/22	ΑF	300	12
Four Springs Lake	7/8/21 – 1/5/22 From 1hr before sunrise to 3hrs after sunset	ABF	300 (only 2 over 500)	5
yingina / Great Lake – except Canal Bay and Tods Corner	All year	ABF	300 brown trout/400 rainbow trout	12 (only 3 rainbow trout)
yingina / Great Lake – Canal Bay enclosed by grid ref. 476050 E 5362584N & 475072E 5361781N	4/12/21 - 3/4/22	ABF	300 brown trout/400 rainbow trout	12 (only 3 rainbow trout)
yingina / Great Lake – Tods Corner enclosed by grid ref. 481761E 5354650N & 481847E 5356012N	All year	ΑF	300 brown trout/400 rainbow trout	12 (only 3 rainbow trout)
Guide Reservoir	7/8/21 – 1/5/22	ABF	300 (only 2 over 500)	5
Gunns Lake	7/8/21 – 1/5/22	ABF	300 (only 2 over 500)	5
Huntsman Lake	All year From Thr before sunrise to 3hrs after sunset	ABF	220	20
Huon River, downstream of the Huonville Bridge	All year	ABF	220	5
Lake Barrington	All year	ABF	300 (only 2 over 500)	5

Water	Open season	Fishing method	Size limit (mm)	Bag limit
Lake Binney	7/8/21 – 1/5/22	ABF	300 (only 2 over 500)	5
Lake Burbury	All year	ABF	220	20
Lake Crescent	7/8/21 – 1/5/22 From 1hr before sunrise to 3hrs after sunset	AF	400 (only I over 500)	2
Lake Dobson	7/8/21 – 1/5/22	ΑF	300	12
Lake Dulverton	7/8/21 – 1/5/22	ABF	300 (only 2 over 500)	5
Lake Duncan	7/8/21 – 1/5/22	ABF	300 (only 2 over 500)	5
Lake Gordon	7/8/21 – 1/5/22	ΑF	220	20
Lake Isandula	7/8/21 – 1/5/22	ABF	300 (only 2 over 500)	5
Lake Kara	7/8/21 – 1/5/22	ABF	300 (only 2 over 500)	5
Lake King William	All year	ABF	220	20
Lake Leake	7/8/21 – 1/5/22	ΑF	300 (only 2 over 500)	5
Lake Lynch	7/8/21 – 1/5/22	ABF	300 (only 2 over 500)	5
Lake Mackintosh	7/8/21 – 29/5/22	ABF	300	12
Lake Pedder	All year	ΑF	220	20
Lake Plimsoll	7/8/21 - 1/5/22	ABF	300	2
Lake Rolleston	7/8/21 – 1/5/22	ABF	300	2
Lake Rosebery	7/8/21 – 29/5/22	ABF	300	12
Lake Rowallan	2/10/21 - 29/5/22	ABF	300	12
Lake Selina	7/8/21 – 1/5/22	ABF	300	2
Lake Skinner	2/10/21 – 29/5/22	ΑF	300 (only 2 over 500)	5
Lake Sorell	7/8/21 – 1/5/22	ΑF	300	12
Lake St Clair	7/8/21 – 1/5/22	ΑF	300	12
Lamberts Dam	7/8/21 – 1/5/22	ABF	300 (only 2 over 500)	5

Water	Open season	Fishing method	Size limit (mm)	Bag limit
Lauriston Reservoir	7/8/21 – 1/5/22	ABF	300 (only 2 over 500)	5
Little Lake	7/8/21 – 1/5/22	ABF	300 (only 2 over 500)	5
Little Pine Lagoon	7/8/21 – 1/5/22	F	300 (only 2 over 500)	5
Little Pine Lagoon outlet canal	7/8/21 – 1/5/22	F	220	5
Little Waterhouse Lake	7/8/21 – 1/5/22	ABF	300 (only 2 over 500)	5
Macquarie River - downstream from its junction with Brumbys Creek to the South Esk River	7/8/21 – 29/5/22	ABF	220	5
Meadowbank Lake	All year	ABF	300 (only 2 over 500)	5
Meander River - downstream from the bridge on Selbourne Road to the South Esk River	7/8/21 – 29/5/22	ABF	220	5
Mersey River, upstream of Lake Rowallan to TWWHA boundary at 432004E 5368027N	2/10/21 – 29/5/22	ABF	220	5
Mersey River, upstream of TWWHA boundary at 432004E 5368027N	2/10/21 – 29/5/22	ΑF	220	5
Montpeelyata Canal	7/8/21 – 1/5/22	ΑF	220	5
National Parks - all rivers (except the upper Mersey and Weld (south) rivers)	7/8/21 — 1/5/22	ΑF	220	5
kanamaluka / River Tamar; downstream of the South Esk River (A7) and North Esk River (A8) road bridges	All year	ABF	220	5

Water	Open season	Fishing method	Size limit (mm)	Bag limit
Penstock Lagoon	7/8/21 – 1/5/22	F	400 (only I over 500)	2
Pet Reservoir	7/8/21 – 1/5/22	ABF	300 (only 2 over 500)	5
Pioneer Lake	All year	ABF	300 (only 2 over 500)	5
Plenty River, next to the Salmon Ponds, reserved for anglers with eligible disabilities	7/8/21 — 1/5/22	ABF	220	I
Risdon Brook Reservoir, reserved for anglers with eligible disabilities	7/8/21 — 1/5/22	AF	300 (only 2 over 500)	5
River Derwent, downstream of the New Norfolk Bridge	All year	ABF	220	5
River Leven, downstream of Whisky Creek	All year	ABF	220	5
River Leven, upstream of the Loongana Road Bridge	2/10/21 – 29/5/22	ABF	220	5
Rossarden Dam	7/8/21 – 1/5/22	ABF	300 (only 2 over 500)	5
Rostrevor Reservoir	7/8/21 – 1/5/22	ABF	300 (only 2 over 500)	5
Shannon Lagoon	7/8/21 – 1/5/22	ABF	300 (only 2 over 500)	5
South Esk River - downstream from the bridge on Storys Creek Road at Avoca to Beams Hollow upstream of Lake Trevallyn, delineated by a straight line between grid reference 506358E 5406426N and 506467E 5406414N	7/8/21 – 29/5/22	ABF	220	5

Water	Open season	Fishing method	Size limit (mm)	Bag limit
South Riana Dam	7/8/21 – 1/5/22 From 1hr before sunrise to 3hrs after sunset	ABF	300 (only 2 over 500)	5
St Clair Lagoon	7/8/21 – 1/5/22	ΑF	300 (only 2 over 500)	5
Talbots Lagoon	7/8/21 – 1/5/22 From 1hr before sunrise to 3hrs after sunset	ABF	300 (only 2 over 500)	5
Tooms Lake	7/8/21 – 1/5/22	ABF	300 (only 2 over 500)	5
Tungatinah Lagoon	7/8/21 – 1/5/22	ABF	300 (only 2 over 500)	5
TWWHA - all rivers except the upper Mersey River and the Weld River- South upstream of grid reference 473359E 5238592N	7/8/21 – 1/5/22	ΑF	220	5
Weld River – North, upstream of Harridge Falls at grid reference 575755E 5443425N	2/10/21 – 29/5/22	ABF	220	5
Weld River – South, upstream of grid reference 473359E 5238592N	2/10/21 – 29/5/22	ΑF	220	5
Weld River – South, upstream of the confluence of the Huon River at grid reference 481046E 5232961N	2/10/21 – 29/5/22	ABF	220	5
Woods Lake	7/8/21 – 1/5/22	ABF	300 (only 2 over 500)	5
Woodwards Canal	7/8/21 – 1/5/22	ΑF	220	5

Western Lakes

The Western Lakes is defined as the Central Plateau Conservation Area west of the A5 Lakes Road and the Walls of Jerusalem National Park.

	toda dria trie vvalis or	,		
Water	Open season	Fishing method	Size limit (mm)	Bag limit
Western Lakes - all lakes (except the Nineteen Lagoons area, Clarence Lagoon and lakes Junction, McKenzie, Meston and Youd).	7/8/21 – 1/5/22	AF	300 (only 2 over 500)	5
Western Lakes - all rivers (except the upper Mersey River)	7/8/21 – 1/5/22	ΑF	220	5
Upper Mersey River and tributaries (upstream of TWWHA boundary at 432004E 5368027N)	2/10/21 – 29/5/22	ΑF	220	5
Clarence Lagoon	7/8/21 – 1/5/22	ΑF	300	2
Junction Lake	2/10/21 – 29/5/22	ΑF	300 (only 2 over 500)	5
Lake Mackenzie	7/8/21 — 1/5/22	A B F Bait fishing I handheld rod only	300 (only 2 over 500)	5
Lake Meston	2/10/21 – 29/5/22	ΑF	300 (only 2 over 500)	5
Lake Youd	2/10/21 – 29/5/22	ΑF	300 (only 2 over 500)	5



Help stop the spread of Covid-19 Download the COVIDSafe app

COVIDSAFE

Western Lakes - Nineteen Lagoons

110000	Western Lakes - Milleteen Lagoons					
Water	Open season	Fishing method	Size limit (mm)	Bag limit		
Carter Lakes	7/8/21 – 1/5/22	ΑF	420	2		
Double Lagoon	7/8/21 - 1/5/22	ΑF	420	2		
East Rocky Lagoon	7/8/21 – 1/5/22	F	n/a	0		
Emma Tarns	7/8/21 - 1/5/22	ΑF	420	2		
First Lagoon	7/8/21 – 1/5/22	ΑF	500	I		
Howes Lagoon Bay	7/8/21 – 1/5/22	F	420	2		
Lake Ada (including Ada Lagoon)	7/8/21 – 1/5/22	AF	300 (only 2 over 500)	5		
Lake Agnes	7/8/21 – 1/5/22	ΑF	420	2		
Lake Augusta	7/8/21 – 1/5/22	A B F Bait fishing I handheld rod only	300 (only 2 over 500)	5		
Lake Baillie	7/8/21 – 1/5/22	ΑF	420	2		
Lake Botsford	7/8/21 – 1/5/22	ΑF	500	I		
Lake Chipman	7/8/21 – 1/5/22	ΑF	420	2		
Lake Dudley	7/8/21 – 1/5/22	ΑF	500	- 1		
Lake Flora	7/8/21 – 1/5/22	ΑF	420	2		
Lake Kay	7/8/21 – 1/5/22	F	300 (only 2 over 500)	5		
Lake Paget	7/8/21 – 1/5/22	ΑF	420	2		
Little Blue Lagoon	7/8/21 – 1/5/22	ΑF	420	2		
O'Dells Lake	7/8/21 – 1/5/22	ΑF	420	2		
Rocky Lagoon	7/8/21 – 1/5/22	F	420	2		
Sandy Lake	7/8/21 – 1/5/22	ΑF	420	2		
Second Lagoon	7/8/21 – 1/5/22	F	420	2		
Talinah Lagoon	7/8/21 – 1/5/22	ΑF	420	2		
Third Lagoon	7/8/21 – 1/5/22	ΑF	420	2		
Tin Hut Lake	7/8/21 – 1/5/22	ΑF	500	- 1		

Boating information

A boat is a motorised boat or manually propelled vessel such as a: kayak, canoe, sit-on-top or float-tube.

Boating in the Tasmanian Wilderness World Heritage Area (TWWHA)

Motorised boating is only allowed on Pillans and Julian lakes, Double Lagoon, lakes Ada, Augusta, Fergus (electric only), Mackenzie, Pedder, St Clair and the Gordon River.

Fishing from a boat

The rules for fishing from a boat include the following:

- You cannot fish from a boat within 100 m of an angler fishing from the shore unless the boat is securely moored.
- You may only fish from a non-motorised boat at Lake Lea and Ada, Shannon, and Talbots lagoons.
- You may not troll from a boat at Penstock and Little Pine lagoons.
- You may take fish from Weir No. I and Weir No. 3 on Brumbys Creek from a boat only propelled manually or by an electric motor.
- You may not fish from a boat in East Rocky Lagoon, Guide Reservoir, Howes Lagoon Bay, Lake Botsford, Carter Lakes, Lake Dudley, Pet Reservoir, Rocky Lagoon, above Weir 2 at Brumbys Creek and any tailrace, impoundment or tributary flowing into Weir 1 at Brumbys Creek.

Only a boat propelled manually or by an electric motor can be used at Curries River Reservoir.

Responsible boating

Anglers must:

- Make sure everyone in a vessel under 6 metres is wearing a life jacket whilst underway.
- Have up-to-date safety and emergency equipment.
- Obey speed limits.
- Not obstruct access to a boat ramp.

Anglers should:

- Take care, particularly in shallow water.
- Check their wash and 'if it's white, it's all right if it's brown, slow down'
- Use an appropriate size boat and low emission motor.
- · Avoid using a drogue in shallow weedy areas.
- Check for and remove weed, mud and other debris from your boat and trailer between waters.

Boating on Penstock and Little Pine lagoons

To protect the environment, please follow these regulations and recommendations.

Penstock Lagoon:

- Stay within the 5-knot speed limit regulation.
- · Use outboard motors only in the designated central corridor.
- Use manual power or boats powered by electric motors outside the central corridor.

- Observe the non-motorised boating zone in Beginners Bay. Little Pine Lagoon:
- Stay within the 5-knot speed limit regulation.
- Use electric motors, row, or paddle north of a line running from the northern end of Bertrams Island to the western shore of the lagoon.

Angling Safety

Fishing is not dangerous but safety around water is essential. Learn how to swim and practice wader safety. Fish with a friend and supervise junior anglers.

Check for emergency warnings.

Be prepared for the weather. Check the forecast at www.bom.gov.au or phone 1900 955 364.

Check the lake levels and river flows by heading to;

- Hydro Tasmania at www.hydro.com.au/water
- Department of Primary Industries, Parks, Water and Environment at www.dpipwe.tas.gov.au/water/water-data
- The Bureau of Meteorology at www.bom.gov.au

Inland Fisheries Officers

Fisheries Officers regularly patrol inland waters throughout Tasmania. Officers check that anglers are complying with the requirements of the *Inland Fisheries Act 1995*. They also collect important information about your catch and angling effort that helps guide fisheries management and planning.

Protecting the fishery and the environment

We all have a responsibility to help protect the natural environment and the fishery through our actions, attitude and behaviour. Please:

- Respect other anglers and freshwater users.
- When wading, avoid soft sediments, weed beds and fragile plants.
- Do not use motorcycles, 4WD or ATV vehicles in wet, boggy or sensitive ecological areas.
- Do not litter take your rubbish with you.
- · Camp in designated camping areas.
- Light fires only in permitted areas. Make sure you completely extinguish all fires.
- Do not fell trees for firewood or destroy vegetation when making camp or collecting wattle grubs.
- · Dispose of fish waste responsibly.
- Use toilets where provided. Otherwise, walk 100 m away from any water body, dig a 15 cm hole and bury your waste including the toilet paper.

Native fish species

Tasmania has 25 species of native freshwater fish. Twelve of these are wholly protected under the *Threatened Species Protection Act 1995*, including the Australian grayling and 11 species of galaxiid.

All species of freshwater crayfish including the giant freshwater crayfish (Astacopsis gouldi) are protected and fishing is prohibited.

Significant penalties apply for taking threatened or protected species.

Pest fish species

Pest fish have the potential to cause significant environmental harm. Pest fish include European carp (*Cyprinus carpio*), all species of mainland yabby (*Cherax* spp .) and Eastern gambusia (*Gambusia holbrooki*). You cannot have any of these fish in your possession.

Goldfish (*Carassius auratus*), redfin perch (*Perca fluviatilis*) and tench (*Tinca tinca*) are also unwanted introduced pests and it is important to prevent any further spread of these species.

It is an offence to transport and release live fish into any inland water in Tasmania without a permit.

Keep out didymo

To help prevent the introduction of the invasive algae didymo, commonly known as rock snot, we ask anglers visiting or returning to Tasmania not to bring used fishing equipment that is damp, wet or contains water into the State.

It takes only a single cell of didymo in a drop of water to transfer this highly invasive pest. 'Check, Clean, Disinfect and Dry' anything used in freshwater.

River Derwent seafood warning

Before eating fish caught from the River Derwent Estuary, including Browns River, check

www.derwentestuary.org.au/fishing-and-seafood-safety/

Accessing waters across private land

An Angling Licence does not provide right of access to rivers and dams in Tasmania.

If in doubt, obtain the landholder's permission and observe all safety warnings and directions.

We have negotiated foot access to some rivers and dams with private landowners.

Anglers using these formal access points should not:

- light fires,
- shoot.
- camp,
- litter.

- · climb fences,
- · cut timber,
 - damage trees,
 - disturb stock,
- be accompanied by a dog,
- enter paddocks or trample crops,
- leave gates other than as they find them (open or closed),
- enter poppy crops, which are strictly enforced licensed areas.
 Anglers may only walk along the perimeter of crops.

Anglers Alliance Tasmania

Anglers Alliance Tasmania (AAT) is the peak body for freshwater anglers. AAT represent the interests of all Tasmanian and visiting licensed anglers.

Anglers should contact AAT with their thoughts and ideas.

Anglers are invited to visit the AAT website at

www.anglersalliance.org.au for more information or to view their

webcams located at many popular waters.

Trout guides

The use of an experienced and accredited guide can make the difference between success and failure for the visiting or novice angler. Tasmania offers professional guiding services from one- day fly fishing lessons for beginners through to fully guided expeditions.

Trout Guides and Lodges Tasmania Inc. (TGALT) is the industry body whose members meet certified and audited accreditation standards, including the Tourism Council of Tasmania endorsement.

For further information, assistance and bookings refer to www.troutguidestasmania.com.au.

Disclaimer

This fishing code is not a comprehensive account or precise statement of the law. The legislation covering inland fisheries is contained within the *Inland Fisheries Act 1995* and subordinate legislation, which can be accessed at www.legislation.tas.gov.au.

We make every attempt to ensure the accuracy and reliability of information published in this fishing code, but it should not be relied on as a substitute for formal advice from the originating bodies or Departments.

The Inland Fisheries Service, its employees and other agents of the Crown will not be responsible for any loss, however arising, from the use of, or reliance on this information. The Tasmanian Inland Fishing Code is printed and published electronically on the IFS website at www.ifs.tas.gov.au

IMPORTANT BIOSECURITY INFORMATION

When visiting or returning to Tasmania, and when moving between fishing locations, remember to...

CHECK, CLEAN, DISINFECT & DRY

...your fishing gear







By thoroughly cleaning your fishing gear you can help prevent the introduction and potential spread of aquatic biosecurity threats, like didymo.

Remembering to Check, Clean, Disinfect and Dry your gear is also an important step towards meeting your General Biosecurity Duty (GBD).





Find out more on the website: www.dpipwe.tas.gov.au/GBD

BIOSECURITY TASMANIA

Department of Primary Industries, Parks, Water and Environment





SALMON PONDS

The first Brown and Rainbow Trout in the southern hemisphere were raised here in 1864. They were the base stock of streams and lakes in Australia and New Zealand.

Visitors can view fish breeding in all its stages, from fingerlings to full-grown trout.



Incorporating 'Pancakes by the Ponds'



Pancakes by the Ponds specialise in savoury and sweet, traditional European style crepes. Fully licensed with Tasmanian wines and quality coffee.

Enjoy fine food and refreshments, overlooking the ponds and gardens.

The Salmon Ponds and restaurant are available for special events, weddings, parties, meetings and functions.

\$6.00 concession entry fee for all Full Season Licence holders during the 2021/2022 season

70 Salmon Ponds Road, Plenty. Ph 03 6261 5663 www.salmonponds.com.au







EVERY SPARE PART YOU NEED FOR YOUR BOAT TRAILER, ALL IN ONE PLACE.

Quality parts, spares and accessories for your Dunbier or McKay boat trailer. From winches and rollers, to wheels and tow balls... even full trailer servicing.



Address: 7 Florence Street, Hobart 7000 • Phone (03) 6232 2322 OPENING HOURS: 8:30am-5pm, Monday - Friday 8am-12pm, Saturday • kingtt.com.au

Introducing the...

Infish App

Access all the essentials for your fishing needs:



Find out where you can fish and how to get there



Buy a fishing licence



Discover which regulations apply to different waters



Find out what fish have been stocked where



Check up to date weather observations, weather forecasts and warnings for all waters



View lake levels and lake web cams

The state of the s

Available from the App store and Google playstore for both iPhone and Android devices

www.ifs.tas.gov.au





FISHERIES HABITAT

PROTECT OUR HERITAGE

The Fund has been established as a public, non-profit Trust to generate money for practical studies and works aimed at improving and restoring habitat for fish and other aquatic life. Contributions are being sought from corporations, government agencies, community organisations and private individuals.



Although the focus of the Fund is on improving freshwater habitats, a key outcome is improved fishing for the angler. The Fund aims to assist in the protection and rehabilitation of many of our inland waters, and to protect Tasmania's world class trout fishery.

IMPROVE FOR THE FUTURE

Tax deductible donations can be made directly to the Secretary/
Treasurer PO Box 575 New Norfolk 7140, or www.ifs.tas.gov.au



Photo by: A. Grodski



Tasmania's waterways are used to generate clean renewable energy and provide some of our most popular fishing spots. Make the most of your next fishing trip - check the Hydro Tasmania website for up-to-date information about lake levels and river flows, boat ramps and campsites around the state.

Stay safe and enjoy your fishing.

